

MONTGOMERY COUNTY PLANNING DEPARTMENT THE MARYLAND-NATIONAL CAPITAL PARK AND PLANNING COMMISSION

MCPB Item No.5 Date: 03-08-12

Schematic Development Amendment SDPA-3-11 (REVISED):YBM Construction, Inc

Elsabett Tesfaye, Planner Coordinator elsabett.tesfaye@mncppc-mc.org John Carter, Division Chief, Area-3 J4C

301-495-1301

john.carter@montgomeryplanning.org 301-495-4575

Completed: 2/28/2012

Description

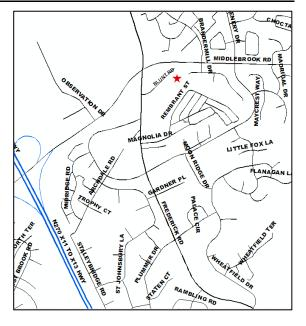
Schematic Development Amendment SDPA-3-11 YBM **Construction, Inc:** Request to amend an approved Schematic Development Plan to reconfigure the location of building and parking facility, add to the height of the previously approved building, correct the size of the property and accommodate current environmental regulations and requirements for a property consisting of approximately 2.06 acres of land in the O-M Zone, located at 19815 Blunt Road in Germantown, Maryland.

Germantown Employment Area Sector Plan

Filing Date: July 5, 2011.

Applicant: YBM Construction, Inc.

Staff Recommendation: Approval



Summary

The subject property was reclassified from the R-60 Zone to the O-M Zone in 1990 by application No. G-619 under the optional method of application. The 1990 Schematic Development Plan (SDP), which was approved with the adoption of G-619, was never effectuated, and the property is currently unimproved. The amended SDP proposes a 4-story, 35,666 square-foot building and a surface parking facility with 107 spaces. The amended plan reflects some changes, driven, in part, by new land use regulations that have become effective over the past 20 years. The amended SDP also proposes to modify the previously approved binding elements.

The proposed development is generally consistent with all applicable standards of the O-M zone and applicable requirements of the Zoning Ordinance. The request is in accord with the land use recommendations of the Germantown Employment Area Sector Plan. The proposed development conforms to the purpose close for the O-M Zone and the general standards for SDP.

The binding elements, as depicted on the latest plan revision (February 23, 2012) are generally acceptable. However, staff recommends that the binding element related to the number of parking spaces be deleted since the number of required parking spaces cannot be determined until Site Plan review.

Upon approval of the SDPA by the County Council, the proposed development will be subject to Site Plan review. Design, Environmental and Transportation elements are to be addressed at Site Plan review process, where the plan will be presented with more developed and refined design, architecture, and landscape details.

RECOMMENDATION

Staff recommends approval of the proposed Schematic Development Plan for the following reasons:

- 1 The proposed application and Schematic Development Plan Amendment are consistent with the purposes, standards and regulations of the O-M zone.
- 2. The proposed application and Schematic Development Plan Amendment will be compatible with existing and planned land uses in the surrounding area.
- 3. The proposed application and Schematic Development Plan Amendment bear sufficient relationship to the public interest, including conformity to the 2009 Germantown Employment Area Sector Plan.

The staff also notes that there is no opposition to the Schematic Development Amendment. Moreover, the amendment does not represent a substantial change from what was approved in 1990 in terms of the proposed use and extent of development on the property. Therefore, staff also recommends that the proposed SDPA be forwarded directly to the District Council, bypassing a public hearing by the Zoning Hearing Examiner.

SDPA-11-3



I. STATEMENT OF THE CASE

Background

The property is a record lot identified in the public records as Lot 18, Block 3 of Plat No. 1733, Plumgar Subdivision. It was reclassified from the R-60 Zone to the O-M Zone in 1990 by application No. G-619 under the optional method of application. The 1990 Schematic Development Plan (SDP) was approved for a three-story general commercial office building and parking facility, but a Site Plan was never reviewed and the property has remained undeveloped.



With the proposed SDPA the applicant proposes to construct a 4-story, 35,666 square-foot general office building. The proposed project also includes 107 surface parking spaces, a 3 foot evergreen hedge, a board on board fence and landscaped buffer along the northern property line abutting the single family residential properties. Access to the building will be directly from a driveway connection to Blunt Road.

The SDPA also proposes amendments of the binding elements set forth in the existing covenant. The applicant has submitted a

revised covenant. If the Council approves the proposed SDPA, the revised covenant will be filed in the land records of Montgomery County, pursuant to the requirements of Section 59-H-2.54.

II. DESCRIPTION OF PROPERTY

The subject site is located at 19815 Blunt Road on the east side of the road. Blunt Road is a short neighborhood road that runs southeast to northeast between Frederick Road and Middlebrook Road creating a small triangle at the southeast corner of the intersection of the two roads. The Germantown Employment area Sector Plan refers to the properties within the triangle as Blunt Road Triangle properties. The subject site is located directly across from these properties. The property is trapezoidal in shape with its front portion, adjacent to the road, narrower than its rear portion. The property is a



record lot that was zoned O-M with the 1990 adoption of Local Map Amendment G-619. It consists of 2.06 acres of land. The property is currently unimproved and lightly forested. The rear portion of the property slops downward toward the rear property line. The property has approximately 110 feet of frontage on Blunt Road which provides access to the site. Blunt Road terminates just short of Middlebrook Road to the northeast

III. SURROUNDING AREA

The surrounding area for this application is generally defined by the following boundaries:

North: Middlebrook Road

West Middlebrook Road and Scenery Drive

South and East Scenery Drive



The neighborhood is characterized by a mixture of commercial and residential uses. The northern portion of the neighborhood is residentially developed with single-family dwellings in the R-60 Zone. The central, western, and northwestern portions are commercially developed in the C-1 and C-3, and RMX-2C/TDR Zones. The eastern portion is developed with mobile homes in the RMX-2C/TDR Zone. The southern portion of the neighborhood is developed with commercial buildings in the C-3 zone and single family detached residences and Townhouses in the R-200 and RT-15 Zones.

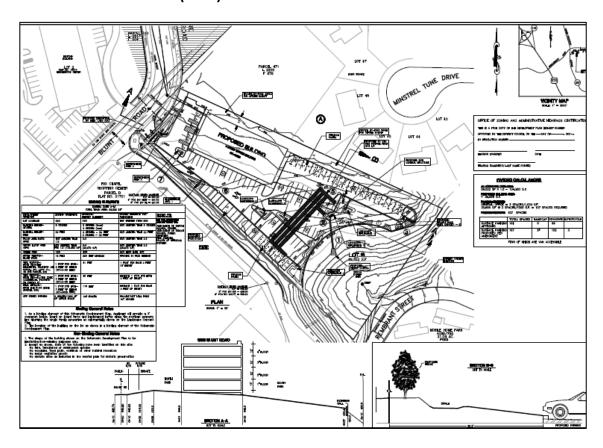
The subject property is surrounded by an undeveloped parcel of land (application for site plan review for a religious institution is pending) and single-family houses to the north, a shopping center to the south' and a mobile home park to the east. Commercial buildings in the C-3 Zone (automobile related uses) are located to the west, across Butler Road.

IV. PLANNING AND ZONING HISTORY

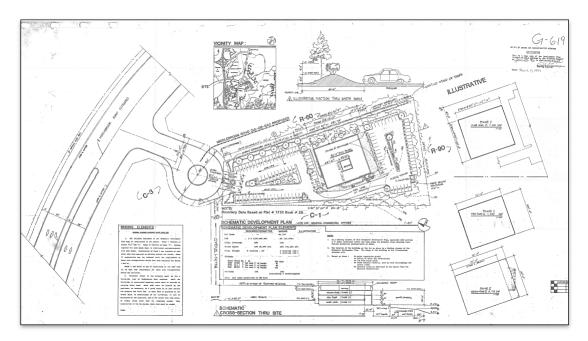
Based on available records, the site was in the R-R Zone prior to 1974. The 1974 approved Sectional Map Amendment (F-939) for Germantown reclassified the property from R-R to R-60. The 1984 SMA (G-404) for the Germantown Planning Area and the 1990 SMA for Germantown and Vicinity confirmed the R-60 zoning of the site. On January 23, 1990, the District Council approved Application G-619 with development restrictions to allow the reclassification of the property from R-60 to O-M. *The 2009 Germantown Employment Area Sector Plan* retained the property in the O-M Zone as limited by the Schematic Development Plan. In the current application the applicant is requesting to amend the Schematic Development Plan (SDP) that was approved in conjunction with the approval of G-619.

V. PROPOSED DEVELOPMENT

Amended Schematic Plan (2012)



Approved Schematic Development Plan (1990)



1. Development Concept

In the current application, the applicant, YBM Construction, requests the following:

- Amend the Schematic Development Plan that was approved in 1990 in conjunction with G-619.
- Bring the 1990, approved Local Map Amendment in compliance with current environmental regulations and requirements relating to stream valley buffers, stormwater management facilities and forest retention.
- Increase the height of the building by one floor and adjust the number of parking spaces accordingly.
- Relocate the approved building and parking facility and decrease the size of the footprint of the building.
- Adjust the road alignment based on the 2009 Sector Plan recommendation.

With the proposed revisions to the SDP, the applicant proposes to construct a 4-story, 35,666 square-foot general office building. The proposed project also includes a surface parking facility with 107 Spaces. The property will be accessed directly from a driveway connection to Blunt Road.

2. Schematic Development Plan Amendment & Binding Elements

The applicant proposes to amend the existing recorded covenant with a new covenant. The amended Binding Elements increase the height and number of stories for proposed building, and change the setback requirements, but all of these are well within the standards of the zone as shown by the following textual binding elements chart submitted with the Amended SDP.

BINDING ELEMENTS

		Existing Zone O-		
		tal Tract Area: 89,5		
Development	Zoning	Approved	Binding Elements for	Binding Use
Standard	Ordinance	Binding Elements	Amendment	Restrictions
Lot Coverage	60%	40%	Not greater than 50%	The following uses
Building Height-stories	5 stories	2 stories (front)	Not greater than 4	are not permitted:
		3 stories (rear)	stories	
Building Height-feet	60 Feet	2 stories – 26	Not greater than 50	Ambulance or
		Feet	Feet	rescue squads,
		3 stories – 38		private.
		Feet		Ambulance or
Floor Area Ratio (FAR)	1.5	0.4	Not greater than 0.4	rescue squads,
Gross Floor Area	1.5	0.4	Not greater than 0.4	public.
(GFA)		(35,679 SF)	(35,679 SF)	Chancery.
Green Area	10%	40%	Not less than 40%	Fire stations.
Front Setback-	15 Feet	220 Feet	Provide 40 Feet	Places of Religious
Blunt Road		minimum	minimum	Worship.
Side Setback-	60'÷3 = 20 Feet	41 Feet	1 foot for each 3 feet of	
From the R-60 zone	(1 foot for each		height	
(Parcel 471 and Lots	3-feet of height)			
44-46)				
Side Setback-	60'÷3 = 20 Feet	40 Feet	Minimum 1 foot for	
From the C-1 zone	(1 foot for each		each 3 feet of height	
(commercial property	3-feet of height)			
on Parcel D)				
Rear Setback-	60'÷3 = 20 Feet	110 Feet	Minimum 1 foot for	
From the R-90 zone	(1 foot for each		each 3 feet of height	
(Parcel 669)	3-feet of height)			
Off Street Parking	3 spaces/1000	104 Spaces	Provide not less than	
	S.F. of office		107 Spaces	
	space			

Binding General Notes

- 1. As a binding element of this Schematic Development Plan, Applicant will provide a 3' evergreen hedge, board on board fence landscaped buffer along the northern property line abutting the single family properties substantially as shown on the Landscape Concept Plan.
- 2. The location of the building on the lot as shown is a binding element of the Schematic Development Plan.

Non-Binding General Notes

- 1. The shape of the building is for illustrative purpose only.
- Except as shown, None of the following have been identified on the site: No rare, threatened or endangered species have been identified No woodland, flood plain, wetlands or other natural resources.

No major vegetative growth.

No historic sites as indicated in the master plan for historic preservation

The approved binding element regarding GFA of 35,679 square foot is retained in the amended Binding elements. However it should be noted that the gross floor area proposed in the amended plan is 35,666 square foot and the number of parking spaces for the proposed development is calculated based on that figure, which is 13 square feet less than the figure in the binding elements table. Given the fact that the proposal is subject to Site Plan review, with possibilities of minor changes and adjustments, the 13 square -foot difference between the two figures would not have notable impact on the proposed development. However, staff recommends that the binding element related to the number of parking spaces be deleted since the number of required parking spaces cannot be determined until Site Plan review.

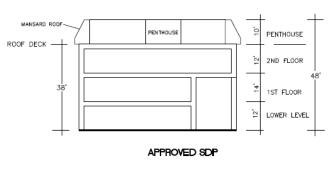
As noted, application G-619 was approved in 1990 to allow the reclassification of the subject property from the R-60 Zone to the O-M Zone. The application was approved with an associated SDP that limited the scope and intensity of development on the property by restricting the use of the property. The 1990 approved SDP included Binding Elements regarding two phases of construction with specific references to the times that construction could commence for each phase. The 1990 Binding Elements also included a specific reference concerning access to the property that calls for a construction of a cul-de-sac link to Middlebrook Road Extended. The 1990 Binding Elements stated that a temporary access be provided by existing Blunt Road until the cul-de-sac is constructed and that the applicant widens Blunt Road between the property and Frederick Road (MD 355) to create a paved width of 20 feet.

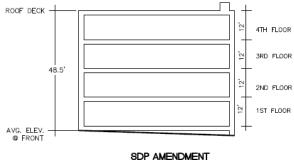
The proposed amendment (SDPA-11-3) amends the approved access and related Binding Elements. Since the 2009 Sector Plan for Germantown Employment Area recommends that Blunt Road be connected with Middlebrook Road, the 1990 approved access via a cul-de-sac is no longer needed. The proposed plan depicts direct access to the property from Blunt Road, and the road's alignment for the planned Blunt Road/Middlebrook connection, consistent with the Sector Plan's recommendation

The proposed Binding Elements and the Binding General Notes are in conformance with the requirements of the zone and most exceed the minimum requirements or are under the maximum permitted. The amended site plan does not propose changes in the gross floor area. The proposed height, technically, is one story higher than the 1990 approved maximum height. Staff finds that the proposed 4-story building with the maximum height of 50 feet is justified for the following reasons:

- (1) The Germantown Employment Area Sector Plan was approved and adopted in 2009, nearly 20 years after the original reclassification of the site from R-60 Zone to the O-M Zone. The Plan confirmed the O-M zoning of the subject property with a specific recommendation for the subject area (Fox Chapel District) within which the property is located. Under the heading "Urban Form", the Plan specifies that "Building heights should not exceed 60 feet along MD 355, stepping down in height to 50 feet to 60 feet along the eastern edge of the district to be compatible with existing residential neighbors" (page 75). The proposed height of 50 feet maximum/4-story conforms to the sector plan's recommendation.
- (2) The originally approved building includes a penthouse level which normally is not included in building height measurement but can

ILLUSTRATIVE - BUILDING HEIGHT





project a perception of a 4-story building. Moreover, the foot print of the proposed building is slightly lesser than that of the previously approved building. The current development plan provides for conservation easement and stream buffer that were not required at the time of the original approval of the plan 20 years ago. The proposed increase by one-story merely compensates for a building area that is dedicated for additional impervious areas.

(3) The location of the proposed building is on a portion of the property that is adjacent to a property proposed for a nonresidential use (a religious institution) and does not border the residential properties located to the northeast. The residential properties will be substantially buffered by evergreen trees and by a fence. The mobile home park to the east is adequately distanced from the proposed building and separated from the proposed building by forest conservation area and stream buffer. The adjoining property to the south is developed with a neighborhood shopping center and the properties to the west across Blunt Road are developed by commercial buildings in the C-3 Zone. The proposed development of the site with a 4-story building would serve as a transition from the more intense developments to the south and west, and it will be consistent with the development pattern that the Sector Plan envisioned for the Fox Chapel District.

In addition to the Schematic Development Plan Amendment, the proposal is also subject to the review and approval of a Site Plan by the Planning Board. The size, scale, design elements, parking facility, forest conservation areas, setbacks, landscaping, green areas and other land use and design elements will be reviewed extensively at the time of Site Plan review.

A declaration of covenants, conditions and restrictions was recorded in conjunction with the Zoning Classification that restricted the development of the property to the conditions and restrictions detailed in the covenant that was executed and sealed on September 29th 1989. In conjunction with this application, the applicant is proposing a new Declaration of Covenant.

3. ADEQUATE PUBLIC FACILITIES.

(a) Water and Sewer Service

The applicant has indicated that the Property is designated for public water and sewer in Water and Sewer Categories W-1 and S-1 respectively by the Montgomery County 10-year Comprehensive Water Supply and Sewerage Systems Plan. The applicant has also provided a letter from WSSC confirming a Phase I approval of the connection of sewer service (see attached letter from WSSC). The changes proposed by this application are not likely to significantly impact the water or sewer systems. Specific findings will be made under adequacy of public facilities as part of subsequent reviews of the plan.

(b) Traffic and Parking

Access to the site is proposed from Blunt Road. Blunt Road will be realigned to

connect to Middlebrook Road. The alignment of Blunt Road/Middlebrook Road proposed in the Schematic Development Plan appears as the alignment of relocated Blunt Road/Middlebrook Road that the applicant, the adjacent property owner, and the public agencies representatives agreed upon. The dedication of land required of the applicant for Blunt Road and the applicant's share of the construction costs for the new Blunt Road to Middlebrook Road shall be determined at the time of Site Plan review. Staff finds that the proposed access point and the internal vehicular and pedestrian circulation system shown on the amended schematic development plan are adequate.

Using the trip generation rates contained in the LATR Guidelines, the 36,000 square feet of office space would generate 53 peak-hour trips and 71 peak-hour trips during weekday AM and PM peak periods, respectively.

Two local intersections were identified as critical intersections for analysis to determine whether they meet the applicable congestion standard of 1,425 Critical Lane Volume (CLV) for the Germantown East Policy Area. The proposed development trips were added to the existing and the background traffic (trips generated from approved but unbuilt developments) to determine the total future traffic. The total future traffic was assigned to the critical intersections to evaluate the total future CLVs. The result of CLV calculation is shown in the following table.

Table I

	Exis	ting	Backg	round	Т	otal
	AM	PM	AM	PM	AM	PM
Frederick Road (MD 355) /Middlebrook Road	1,224	1,297	1,225	1,317	1,255	1,326
Frederick Road (MD 355) /Gunners Branch Road	961	1,134	965	1,143	966	1,155

As shown in the above table, all existing intersections analyzed are currently operating at acceptable (1,425 CLV) congestion standards. These acceptable congestion standards are projected to continue under the background and total development conditions. Therefore, the application satisfies the LATR requirements.

The site is located in the Germantown East Policy Area where there is a 50 percent PAMR trip mitigation requirement according to the County's Growth Policy. The applicant will be required to address this PAMR issue at the time of Site Plan review as a part of the APF findings.

Staff concludes that the proposed schematic development plan amendment application for the 35,666 square feet of office space development with proposed access, internal circulation, and pedestrian facilities shown on the amended schematic development plan will be adequate and approval of this application will not result in an adverse impact on the surrounding roadway network. The APF findings including the LATR and PAMR tests will be addressed at the time of Site Plan review. Based on staff's review of the submitted traffic study and amended schematic development plan dated January 18, 2012, the following transportation requirements related to approval of this schematic development plan amendment application are recommended.

- The dedication of part of the property for alignment of Blunt Road/Middlebrook Road shall be determined at the time of Site Plan review.
- The Adequate Public Facility (APF) review will be done at the time of Site Plan review.

4. ENVIRONMENT

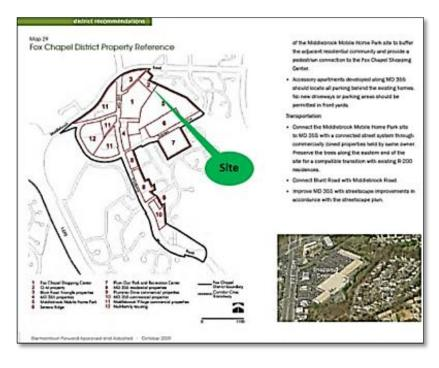
The 2.06-acre property is located in the Great Seneca Creek watershed, which is classified by the Maryland Department of the Environment (MDE) as Use I waters. There are no existing structures on the property. The property contains approximately 1.37 acres of high priority forest. There are three (3) trees greater than 30 inches in diameter at breast height (DBH), and ten (10) trees between 24 and 30 inches DBH located on or adjacent to the site. The remainder of the site consists of an open field and a hedgerow. A seep exists within the forest, in the southern corner of the property, and flows in a southerly direction before flowing off-site. There is a 100-foot wide environmental buffer on the property, associated with the seep. There are steep slopes (≥25percent) located in the southern and eastern portion of the property, within the forest stand. There are no wetlands, 100-year floodplain, or highly erodible soils on the site.

The applicant has submitted a preliminary FCP. The following comments are based on a conceptual review (see attached memo dated 1/16/2012 from Mary Jo Kishter). Additional comments and recommendations will be provided at time of formal FCP submission with the Site Plan.

1. Staff recommends that the applicant strive to retain an additional 1,307 square feet of forest on-site, adjacent to the forest proposed to be retained within the environmental buffer. This would result in a planting requirement of 0.03 acres that could be met by reforesting the portion of the environmental buffer that is not forested (priority area). This reforestation is currently shown on the provided FCP. The additional 0.04 acres of required reforestation would not be necessary.

2. If the applicant is not able to retain the additional forest as described above, credits from proposed on-site landscaping or payment of fee-inlieu to the M-NCPPC forest conservation fund may be acceptable to meet the remaining forest conservation requirement. The applicant will need to provide evidence that the landscape areas will provide adequate soil volume for the plants to thrive and reach their 20-year canopy coverage for which credit is given. Additionally, the area of projected 20-year canopy coverage credit may not overlap with the other trees receiving credit (areas may not count more than once towards meeting the forest conservation requirement). The Forest Conservation Plan will need to show the projected 20-year canopy of each of the trees for which forest conservation credit is proposed. The the preference is to retain as much forest as possible on-site to avoid reforestation. The 0.03 acres of reforestation proposed in the environmental buffer is a priority area and staff supports this.

VI. MASTER PLAN AND COMPATABILITY

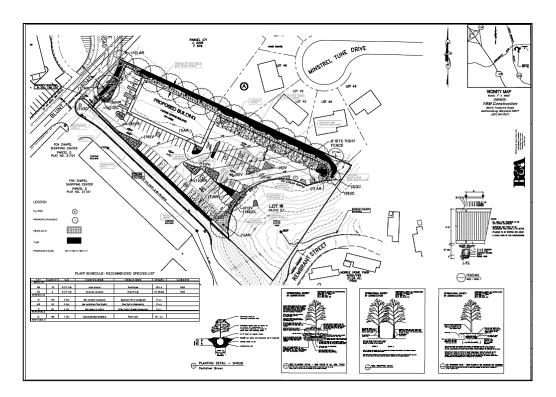


The proposed project is within Germantown the Employment Area Sector Plan, which has general and specific recommendations and comments in terms of Land use (pages 75-77) for the area identified as the Fox Chapel District **Property** within which the property is located. There is no specific recommendation for subject O-M zoned property. Staff finds that the proposal is generally consistent with the goals and objectives of the Sector Plan. Stepping down the proposed height of the

building to 50 feet along the eastern edge of the *Fox Chapel District* is consistent with the Sector Plan recommendation for compatibility with the "existing residential neighbors".

The Sector Plan states "Preserve the trees along the eastern end of the (mobile home) site for a compatible transition with existing R-200 residences. The amended SDP provides for forest conservation areas that generally address this recommendation. A final forest conservation plan will be submitted as part of the Site Plan review process of the proposal.

This provision introduces the consideration also for retention of trees along the edges of the property to provide compatible transitions to adjacent properties. The amended SDP indicates provision for an evergreen hedge at the northeastern property-line. In response to staff's recommendation the conceptual landscape plan has been revised to include a 6-foot-high sight tight fence along that portion of the northern property line abutting the residential properties.



VII. ANALYSIS

Although the Zoning Ordinance does not set forth standards for Schematic Development plans, through the years, based on the case law, the following general standards have been developed and applied, both for original classification and amendments, in the hearing examiner's findings:

- 1. The proposed plan complies with the requirements of the Zone and its purpose clause.
- 2. The proposed reclassification will be compatible with existing and planned land uses in the surrounding area.
- The proposed reclassification bears sufficient relationship to the public interest to justify its approval. Factors considered public interests include, conformity to Master Plan, the recommendations of the Planning Board and its staff, and possible adverse effects on the surrounding area, public facilities and the environment as well as other factors determined by the council to be of public interest

A. PURPOSE CLAUSE AND ZONE REQUIREMENTS

Pursuant to Section 59-C-4.310, the purpose of the O-M Zone is to provide locations for moderate-intensity office buildings in areas outside of central business districts. It is intended that the O-M zone be located in areas where high-intensity uses are not appropriate, but where moderate intensity office buildings will not have an adverse impact on the adjoining neighborhood. This zone is not intended for use in areas which are predominantly one-family residential in character.

The fact that an application complies with all specific requirements and purposes set forth herein shall not be deemed to create a presumption that the application is, in fact, compatible with surrounding land uses, and, in itself, shall not be sufficient to require the granting of an application.

Conformanc	e with Applicable Dev	elopment Standard	S
Current Development Standards-O-M Zone	Required 59-C-4.31	Proposed	Binding Elements
Minimum Lot Area	N/A	89,522 SF	
Maximum Lot Coverage 59-C-4.311(1)	60%	Not greater than 50%	
Maximum Building Height 59-C-4-311(2)	60 FT/5stories	50 FT/4 stories	Not Greater than 50 FT/4 stories
Minimum Green area 59-C-4.311(3)	10%	Not less than 40%	Not less than 40%
Minimum Lot Frontage	110 <u>+</u> FT	110 FT	
Maximum Floor Area 59-C-4.312	1.5	0.40 (35, 666SF)	Not Greater than .4 (35,679 SF)
Minimum Building Setback 59-C-4.313			
Front Setback (Blunt Rd)Side Setback-north (R-60	15 FT	55 FT	40 FT (min)
property non- residential) Side Setback-south (shopping	1 FT/ 3FT of height	17 FT	1 FT/3 FT of height
center)		17 <u>+</u>	Minimum 1 FT/3 FT of height
Rear Setback (mobile home park)		265 <u>+</u>	Minimum 1 FT/3 FT of height
Parking Setback ❖ Side Setback (FromR-60 residential)	20FT	20 FT	

Conformance with Applic	cable Parking Standards
REQUIRED	PROPOSED
3sp/ 1,000 SF floor area (Office)	35,666x3/1000=106.99=107sp
*35,666x3/1000=106.99=107	• Regular sp=102
	 Handicap sp=5
Total parking spaces	107 sp
*Maximum Floor area allowed to meet	
the parking requirement	
Motorcycle parking:	
2%of total not to exceed 10	
107x.02=2.14=3 spaces	3 sp
Bicycle parking	
1sp/20 automobile sp	
107÷20=5.35=6	6 sp

The proposed development is in character with the prevailing development pattern that currently exists in the immediate area. The property is surrounded by a mixture of uses: an R-60 zoned future site of a Mosque and single-family residential properties (in R-60 Zone) to the north, trailer homes to the east, a shopping center and mobile home park in the RMX-2C/TDR to the south, and commercial developments on C-3 zoned properties to the west across Blunt Road. The latest sector plan (2009), adopted 19 years after the rezoning of the property to O-M Zone, confirmed the property's zoning which allows for development with a moderate-intensity office building. The proposed development would be compatible with existing as well as future land uses in the surrounding area.

The application complies with the purposes of the O-M Zone to provide locations for moderate intensity office buildings in areas where high-intensity uses are not appropriate, but where moderate intensity office buildings will not have an adverse impact on the adjoining neighborhood. At the site plan stage, careful attention should be given to the provision of sufficient and adequate landscaping, access, on site circulation, screening and buffering, and Forest Conservation requirements.



The proposed access points and internal vehicular circulation system shown on the development plan are safe, adequate and efficient. The Internal roads are proposed to be private roads. The number of parking spaces will support the proposed use, and meets the parking requirements. The applicant has responded to staff suggestions to make some changes to the originally proposed circulation pattern and overall parking facility design. Although, the revised plan

offers a somewhat improved circulation pattern, issues concerning the placement of the handicap parking places and the location of parking spaces within the front yard would need to be further explored. These issues as well as the final decision on the total required parking spaces will be addressed and determined at the time of Site Plan review.

The development plan provides for approximately 1,435 square feet of right-of-way dedication along Blunt Road.

VIII. COMMUNITY CONCERNS

In response to staff's inquiry about community outreach, the applicant indicated that presentations were made to members of the community on the proposed Schematic Development Plan Amendment on a couple of occasions within the past seven years. Documents submitted into the record by the applicant indicate that two meetings were held with the community on Wednesday April 22, 2009 and on November 7, 2007 (See Attachment C).

At the time of this writing, staff has not received any direct comments from the community either in support or in opposition to the proposal. Prior to site plan submittal, the applicant will be required to hold a public meeting to present the plan.

IX. CONCLUSION

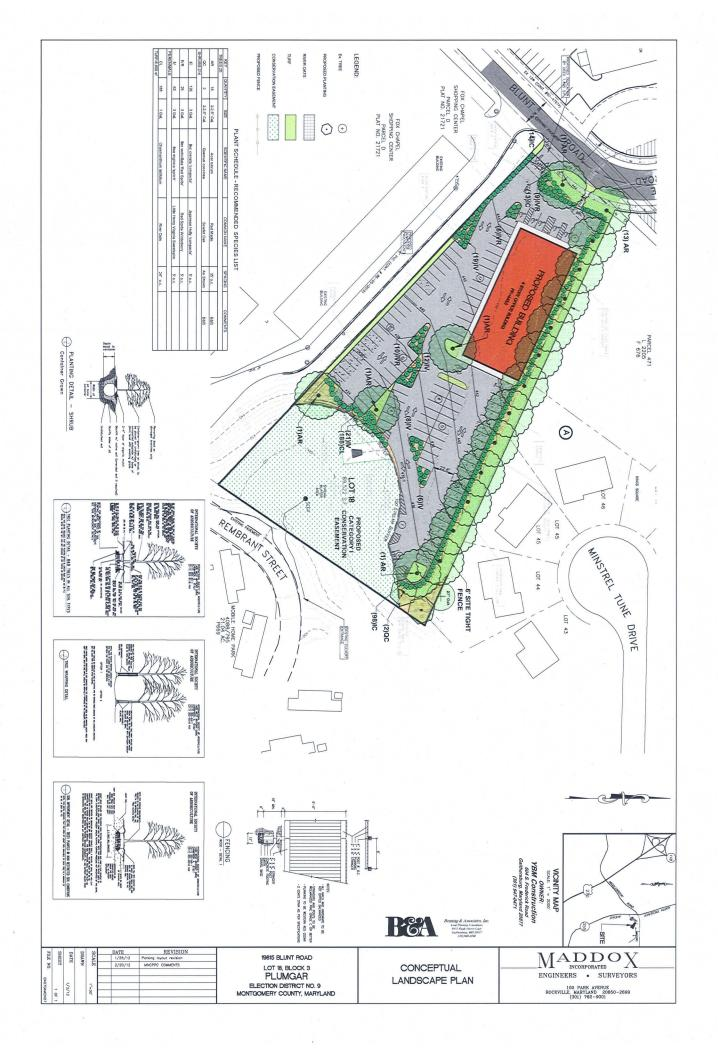
Staff concludes that the proposed Schematic Development Plan Amendment SDPA-11-3 complies with the purpose clause and the development standards of the O-M Zone. The requested SDPA will be compatible with the existing and planned land use in the surrounding area, and it bears sufficient relationship to the public interest to justify its approval. Staff also recommends that if the application is recommended for approval by the Planning Board, a public hearing with the Zoning Hearing Examiner should not be required and that the application should be sent directly to the County Council.

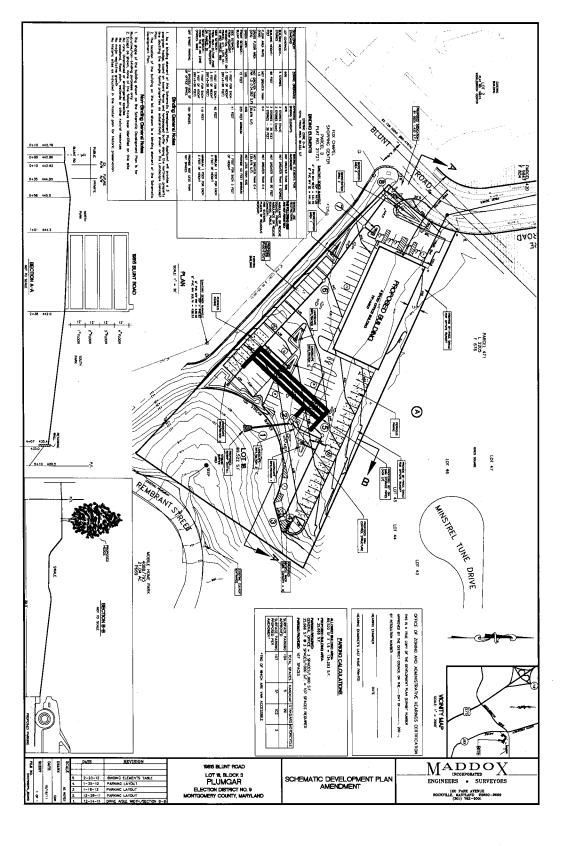
ATTACHMENTS:

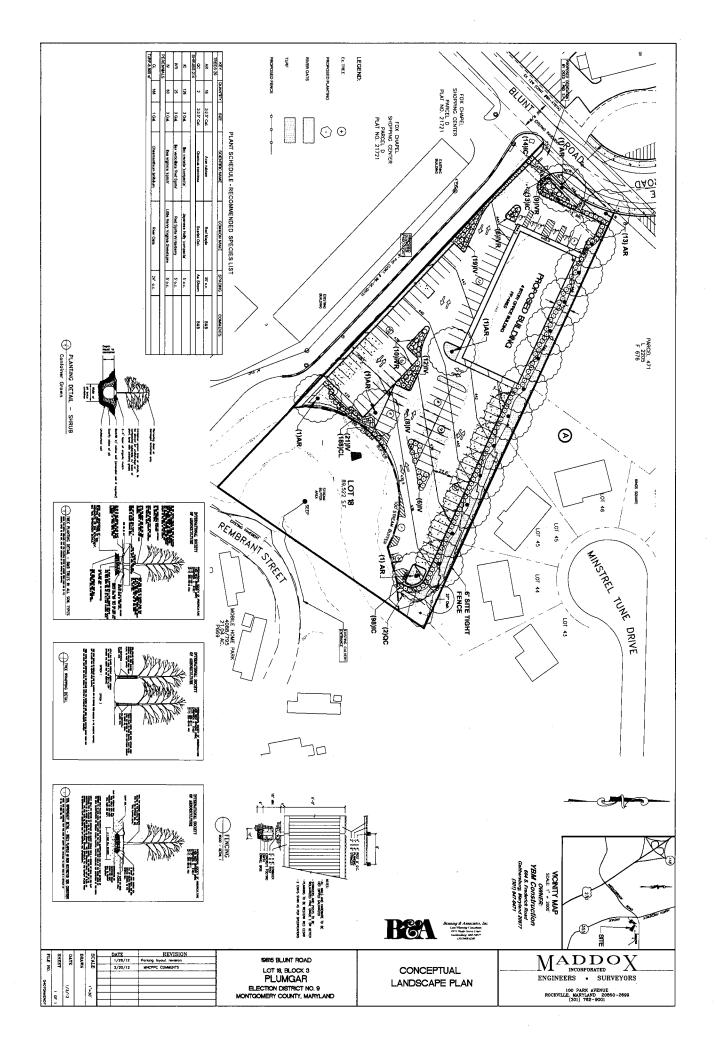
- A. Plans and Drawings
- B. Referral comments
- C. Documentary evidences

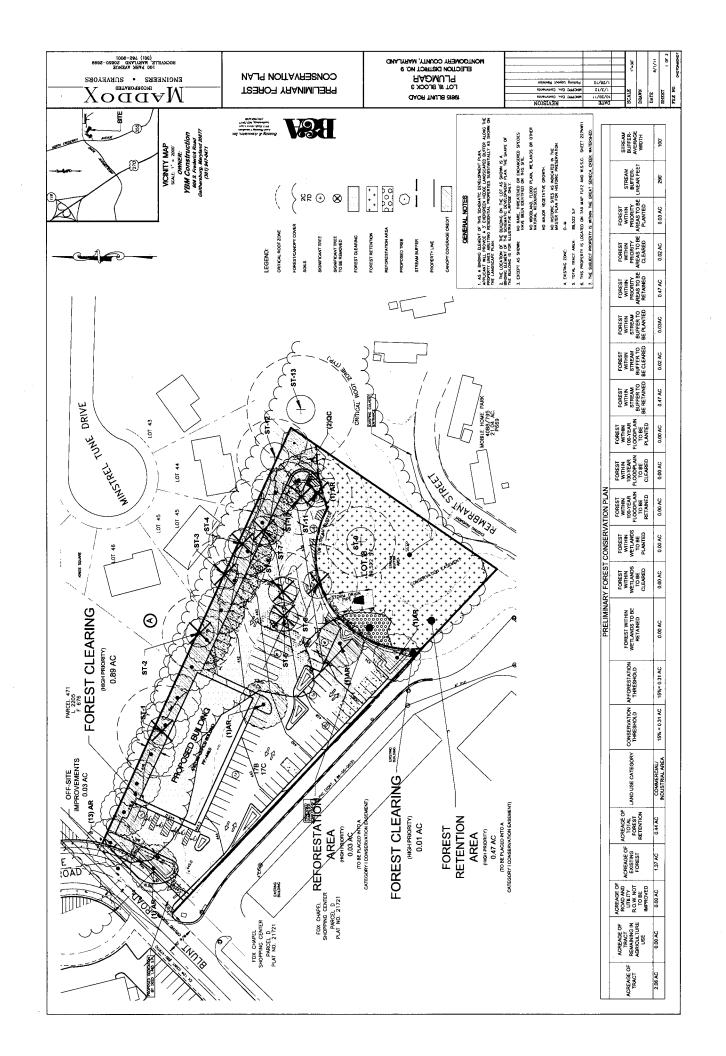
ET/SDPA-11-3/02/03/12

PLANS AND DRAWINGS









(301) Les-8001 BOCKAHTE' RYBAIYAD S0860-5688 100 BYBK YAEANE

 $\mathbb{N}_{\mathbf{P}\mathbf{D}\mathbf{D}\mathbf{O}X}^{_{\mathsf{Incohorusp}}}$

CONSERVATION PLAN PRELIMINARY FOREST

ELECTION DISTRICT NO. 9
MONTGOMERY COUNTY, MARYLAND тот в, въсск з РЦИМСДРР

				11/1/9	2 00.2	270MEND7
noisiveR Juoyo,I gnicheA	1/56/12	-				8
MNCPPC Env. Comments	1/2/15	i i	=	l.,	h-	2
MNOPPIC Env. Comments	11/02/01	18	NA.	DATE	SHEET	ä
REVISION	arvo_	70	ء	۵	<u></u>	E





			Ε.	TREE TABLE		
TREE MUMBER	BOTANICAL NAME	COMMON NAME	SIZED.B.H.)	COMMON NAME SIZED, B. K.) TREE CONDITION	COMMENTS	STATUS
1-18		White Oak	'n	Moderate	Signt lean, abnormal not fare, Poison by on trusk to canopy, sap rot in canopy, dead and broken branches with decay, who through upper trusk.	To be removed with approval of approval of approval of approval
ST2	Acerugum	20 20 20 20 20 20 20 20 20 20 20 20 20	77	Hazard Poor	Signt lean, concrete on root color, Grapevine on trunk, poor lower branch structure, lots of internal decay, several broken leaders, reactionary growth	of removed
ST3	Quercus ruba	Northern Red Oak	k	Moderale	White Oak and Cheny saping suckering from root coller. Virginia Cheper 6 Graperine on brank, broken lands with decay in canopy	To be removed
ST4	Quercus alba	White Oak	24.	Moderate	Gall on bunk, reactionary wood growth	To be removed
\$16	Charcus alba	White Oak	36	Good-Moderate	White Oak auckeing from root coller, Poison by on trute, dead limbs in canopy	To be removed
87.6	Linodendron tulipilera	Tulin Poplar	29" (approximate)	Moderate-Poor	Poor canopy architecture, Poston by on trunk	To be removed
SF-7	Goercus velatine	Black Cask	J.	Hazard (Poor)	Poteon My on trunk, dead limbs with deback and deay in carology dimpsolve and asp not in emogy with poor activisation possible internal death, bore damage, weak structural feath attachment, valori sprouts	To be removed with approval of specimen tre-variance
STS	Osecus State	Wilde Oak	k	Moderate-Poor	Water sprouts, dead and broken limbs in canopy, cherry septing a uckering from root colles, reactionery wood growth in center of trunk, possible internal decay, Grapenine or trunk.	of Personal Personal
87.8	Overcus after	White Oak	k	Dood-Moderate	Dead and broken limbs with sap rot in canopy	To remain
SF10	Quercus rubos	Northern Red Oak	27.5	8	White Mulberry growing out of not collar, girding roots, dead limbs with decay and debock in canopy	To be removed
81-11	Overcus alba	Wilde Oek	ķ	988	Poison by en trunk, water sprouts, co- dominant stems, cheny the growing out of not coller.	To be removed
SF12	Overcue elbo	Winte Oak	277 (approximate)	Moderate	Water sprouts, slight lean, Polson hy on bunk, wefcal crack in trunk, barbed was in trunk, exposed roots, the should be watched for further decline	To be removed with approval from neighbor
57-13	Lindendron tulipitera	Tulip Poplar	36" (approximate)	Offette / Hazard (Poor)	Sucker growth from not caller, large cardy. In lower trusk and root coller, dead limbs with decay in canopy, tree is a hazard and should be removed ASAP.	To remain

0.52 0.90 0.00

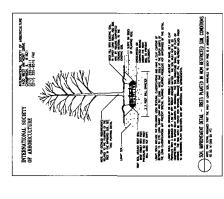
NOTES:
1) THE 208 ACRE TOTAL TRACT AREA INCLIDES 33 ACRE OF OFF SITE IMPROVEMENTS.

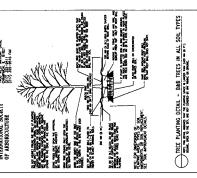
2) dat acre reforestation recuirement to be net by dus acres of onsite reforestation plantage with the remaining data acres satisfied by on site. Langgape Plantage.

28888

0.00 0.00 ¥ 8

≦8 9 A 8





MITEMATICAL SOCITY OF ABORDALINE CAMPAIN AT 61821 (211) US-9516 FM	AND STATE OF THE S	BAB TREES IN ALL SOIL TYPES
INTERNATIONAL SOCIETY OF ARBORICULTURE		TREE PLANTING DETAIL -

SPECIES LIST	
PLANT SCHEDULE - RECOMMENDED	

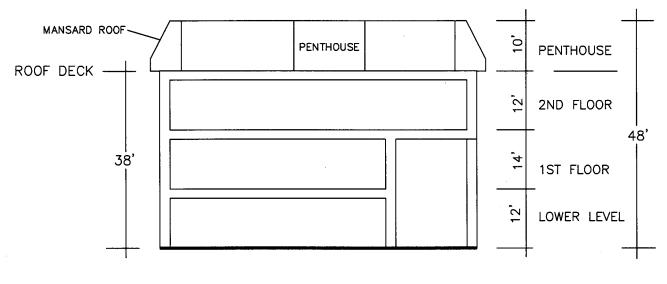
æ	JANTHY 18	22.5° Cal.	SCIENTIFIC NAME Acentrum	COMMON NAME	SPACING 36 e.c.	COMMENTS
8	7	22.5 Cal.	Quartum cocciness	Scarlet Oak	As Shown	848

3. CANOPY COVERAGE FOR PROPOSED TREES:

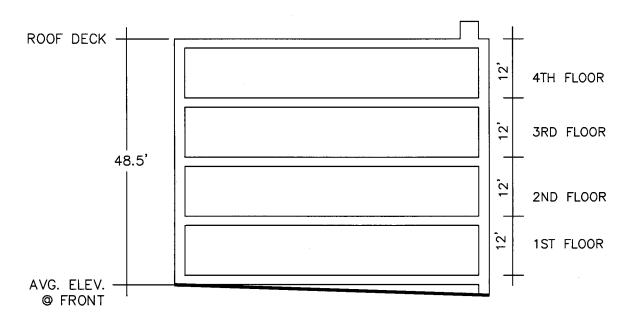
Source: Trees - Approved Technical Manual: The Menyler & 87

NOTES: 1.20 YEAR COVERAGE SHOWN FOR 20 PROPOSED THEES IS 21,1523 SF. 2. IN CREDIT RECEIVED FOR 16,123 SF OF CANOPY COVERAGE IS 5,288 SF (.12 ACRES) -MATURE CANOPY COVERAGE (20 yr.) FOR Scarlet Oak 26' DIAMETER. -MATURE CANOPY COVERAGE (20 yr.) FOR Red Maple 48' DIAMETER.

ILLUSTRATIVE - BUILDING HEIGHT



APPROVED SDP



SDP AMENDMENT

REFERRAL COMMENTS

MEMORANDUM

TO:

Elsabett Tesfaye

Area 3 Division

FROM:

Ki H. Kim, Transportation Planner/Coordinator

Area 3 Division

SUBJECT:

LATR for Schematic Development Plan Amendment No. SDPA-11-03

Plumgar Property Germantown

This memorandum is the result of the Local Area Transportation Review (LATR) analysis for the 36,000 square feet of office space development proposed under the subject schematic development plan amendment application.

A traffic study was submitted to determine the impact of the proposed development on area transportation system. Using the trip generation rates contained in the LATR Guidelines, the 36,000 square feet of office space would generate 53 peak-hour trips and 71 peak-hour trips during weekday AM and PM peak periods, respectively.

Two local intersections were identified as critical intersections for analysis to determine whether they meet the applicable congestion standard of 1,425 Critical Lane Volume (CLV) for the Germantown East Policy Area. The proposed development trips were added to the existing and the background traffic (trips generated from approved but unbuilt developments) to determine the total future traffic. The total future traffic was assigned to the critical intersections to evaluate the total future CLVs. The result of CLV calculation is shown in the following table.

Table I

	Exis	sting	Backg	round	To	tal
	AM	PM	AM	PM	AM	PM
Frederick Road (MD 355) /Middlebrook Road	1,224	1,297	1,225	1,317	1,255	1,326
Frederick Road (MD 355) /Gunners Branch Road	961	1,134	965	1,143	966	1,155

As shown in the above table, all existing intersections analyzed are currently operating at acceptable 1,425 CLV congestion standards. These acceptable congestion standards are projected to continue under the background and total development conditions. Therefore, the subject application satisfies the LATR requirements.

MEMORANDUM

TO:

Elsabett Tesfaye

Area 3 Division

FROM:

Ki H. Kim, Transportation Planner/Coordinator

Area 3 Division

SUBJECT:

Schematic Development Plan Amendment No. SDPA-11-03

Plumgar Property Germantown

This memorandum is Transportation Planning staff's review of the subject schematic development plan amendment application. The application includes 38,300 square feet of office space proposed in Lot 18, Block 3, known as the Plumgar Property, located on the east side of Blunt Road, south of Middlebrook Road in the Germantown East Policy Area.

RECOMMENDATION

Based on our review of the submitted traffic study and amended schematic development plan dated January 18, 2012, Transportation Planning staff recommends the following condition as part of transportation requirements related to approval of this schematic development plan amendment application.

- 1. Total development under this schematic development plan amendment application is limited to 38,300 square feet of office space as shown on the amended schematic development plan and analyzed in the traffic study.
- 2. The dedication of part of the Subject Property for alignment of Blunt Road/Middlebrook Road shall be determined at the time of Site Plan review.
- 3. The Adequate Public Facility (APF) review will be done at the time of Site Plan review.

DISCUSSION

Site Access and Vehicular/Pedestrian Circulation

Access points to the site are proposed from Blunt Road. Blunt Road will be realigned to connect to Middlebrook Road. The alignment of Blunt Road/Middlebrook Road proposed in the

Schematic Development Plan appears as the alignment of relocated Blunt Road/Middlebrook Road that the applicant, the adjacent property owner, and the public agencies representatives worked out to agree upon. The detailed dedication of part of the Subject Property for Blunt Road and the applicant's participation share of constructing the new Blunt Road to Middlebrook Road shall be determined at the time of Site Plan review. Staff finds that the proposed access point and the internal vehicular and pedestrian circulation system shown on the amended schematic development plan are adequate.

Local Area Transportation Review (LATR)

Based on information contained in the traffic study submitted by the applicant, the revised density for the Plumgar Property with the proposed 38,300 square feet of office space can be adequately accommodated by the existing intersection and roadway system in the vicinity of the site. The detailed LATR analysis will be conducted at the time of Site Plan review as a part of the APF findings.

Policy Area Mobility Review (PAMR)

The site is located in the Germantown East Policy Area where there is a 50% PAMR trip mitigation requirement according to the County's Growth Policy. The applicant will be required to address this PAMR issue at the time of Site Plan review as a part of the APF findings.

CONCLUSION

Staff concludes that the proposed schematic development plan amendment application for the 38,300 square feet of office space development with proposed access, internal circulation, and pedestrian facilities shown on the amended schematic development plan will be adequate and approval of this application will not result in an adverse impact on the surrounding roadway network. The APF findings including the LATR and PAMR tests will be addressed at the time of Site Plan review.

MEMORANDUM

TO:

Elsabett Tesfaye, Planning Area 3

FROM:

Mary Jo Kishter, Planning Area 3

DATE:

January 16, 2012

SUBJECT:

SDPA 11-03

19815 Blunt Road

The 2.06-acre property located at 19815 Blunt Road, is located in the Great Seneca Creek watershed, which is classified by the Maryland Department of the Environment (MDE) as Use I waters. There are no existing structures on the property. The property contains approximately 1.37 acres of high priority forest. There are three (3) trees greater than 30 inches in diameter at breast height (DBH), and ten (10) trees between 24 and 30 inches DBH located on or adjacent to the site. The remainder of the site consists of an open field and a hedgerow. A seep exists within the forest, in the southern corner of the property, and flows in a southerly direction before flowing offsite. There is a 100-foot environmental buffer on the property, associated with the seep. There are steep slopes (≥25%) located in the southern and eastern portion of the property, within the forest stand. There are no wetlands, 100-year floodplain, or highly erodible soils on the site.

Planning staff has completed a preliminary review of the submitted Forest Conservation Plan (FCP) for this property. For a Schematic Development Plan, a formal review of the FCP is not conducted, and the Planning Board does not act on the FCP. Staff's formal review and recommendations to the Planning Board regarding the FCP will be done at the time of Site Plan; however, the applicant has submitted a FCP and we offer the following comments based on a conceptual review. Additional comments and recommendations will be provided at time of formal FCP submission with the Site Plan.

- Staff recommends that the applicant strive to retain an additional 1,307 square feet of forest
 onsite, adjacent to the forest proposed to be retained within the environmental buffer. This
 would result in a planting requirement of 0.03 acres that could be met by reforesting the
 portion of the environmental buffer that is not forested (priority area). This reforestation is
 currently shown on the provided FCP. The additional 0.04 acres of required reforestation would
 not be necessary.
- 2. If the applicant is not able to retain the additional forest as described above, credits from proposed onsite landscaping or payment of fee-in-lieu to the M-NCPPC forest conservation fund may be acceptable to meet the remaining forest conservation requirement. The applicant will need to provide evidence that the landscape areas will provide adequate soil volume for the plants to thrive and reach their 20-year canopy coverage for which credit is given. Additionally, the area of projected 20-year canopy coverage credit may not overlap with the other trees receiving credit (areas may not count more than once towards meeting the forest conservation).

requirement). The Forest Conservation Plan will need to show the projected 20-year canopy of each of the trees for which forest conservation credit is proposed. Again, the preference is to retain as much forest as possible onsite to avoid reforestation. The 0.03 acres of reforestation proposed in the environmental buffer is a priority area and staff supports this.

G:\Mary Jo\Staff Memos - PB\SDPA-11-03_S19815BluntRoad_mjk.doc

December 15, 2011 Draft Page 1 of 3

Plumgar Property, Germantown 19815 Blunt Road Amendment to Schematic Development Plan

Team 3 Master Plan Comments
Prepared by R. Cashion

Consistency with the October 2009 Approved and Adopted Germantown Employment Area Sector Plan

A. Master Plan Consistency

Sector Plan (SP) land use provisions and findings related to the project as proposed -

Land Use (Fox Chapel Land Use section of Sector Plan, SP pgs. 74 and 75)

The plan conforms to the land use and density provisions of the Oct. 22, 2009 Approved and Adopted Germantown Sector Plan. There are, however, provisions in the Sector Plan that dictate refinements are necessary for a final site plan.

1. The SP pg. 74 states that "the Fox Chapel District will become the commercial hub at the intersection of MD 355 and Middlebrook Road"

Consistent with the SDP as proposed the subject site is shown as Office use on the Fox Chapel Land Use Plan, SP pg. 74. The Office designation conforms to the Sector Plan's key recommendations including to "increase employment", SP pg. 9, in the planning area.

2. The Sector Plan, SP pg. 74, states that the vision of the plan "can best be accomplished by cooperation among property owners and a coordinated development plan".

The SDP shows an alignment for Blunt Road at the property frontage, therefore coordination and all required **roadway dedication should be a condition of approval** for the SDP.

Additionally, the SDP shows that **storm water management is a significant consideration** for the project therefore coordination with adjacent property owners may be required at site plan. For stormwater management such anticipated **coordination may be appropriate as a condition** for the SDP.

3. The Sector Plan, Pg. 75, references the "objective to **provide connections** between the residential and commercial portions of the area."

The SDP as proposed does not include a well defined pedestrian route from the eastern portion of the site to Blunt Road and to a continuous sidewalk at Blunt Road. **Improved pedestrian circulation should be provided**.

4. The existing and proposed **zoning** for the subject property is **O-M Office building**, moderate intensity, SP pg.84.

The **proposed office use** with an allowable 134,283 sq . ft. of office space and with 4 floors and 38,300 sf of office proposed **conforms to this zoning category**. (definition of 'moderate' should be verified with the ordinance)

Urban Form (Fox Chapel Land Use section of Sector Plan, SP pgs. 75 and 76)

1. "Building heights ... stepping down in height to 50 to 60 feet along the eastern edge of the district to be compatible with existing residential neighbors".

The SDP is consistent with this height provision as it includes the office building at not greater than 50 feet.

Transportation (Fox Chapel Land Use section of Sector Plan, SP pg. 76)

1. The Sector Plan states "Preserve the trees along the eastern end of the (mobile home) site for a compatible transition with existing R-200 residences.

This provision introduces the consideration also for retention of trees along the edges of the subject property to provide compatible transitions to adjacent properties. The SDP does indicate provision for a hedge at the northeastern property line however the plan does not adequately address retention of trees or the provision of full planting buffers along the parking areas at the northeastern and southwestern property lines. Approval of the SDP should be conditioned upon the provision for adequate screening of the surfave parking areas.

2. The Sector Plan states "Connect Blunt Road with Middlebrook Road", SP pg. 76.

Preserve the trees along the eastern end of the (mobile home) site for a compatible transition with existing R-200 residences.

The SDP addresses this provision with the proposed ROW and alignment extention of Blunt Road.

3. "Building heights ... stepping down in height to 50 to 60 feet along the eastern edge of the district to be compatible with existing residential neighbors".

The SDP is consistent with this height provision as it includes the office building at not greater than 50 feet.

B. Urban Design Guidelines

 The SDP as proposed generally complies with the provisions of the Germantown Sector Plan Urban Design Guidelines - See M-NCPPC web resources, pgs. 44 and 45 here -http://www.montgomeryplanning.org/community/germantown/documents/GermantownUDG.p
 df The alignment of Blunt Road as shown in the above referenced pages of the Sector Plan Design Guidelines differ from the existing alignment of Blunt Rd. and the proposed alignment as shown for the SDP. Comments from transportation staff regarding the alignment of Blunt Rd. as shown in the proposed SDP are necessary.

C. Added Comments

- 1. Required setbacks from the adjacent R-60 zoned property to the north, at Parcel 471, should be verified. Setback requirements for the adjacent sing. fam. detached lots to the north should also be verified and checked with the data table. A 3 to 1 setback requires a minimum setback of 16 ft. and 17 ft. is shown on the plan adjacent to Parcel 471. Final grading may require a larger setback.
- 2. Continuous, dense landscape planting as screening for the surface parking areas is necessary at the northeast and southwest site property lines. A revised binding element for adequate screening at the site perimeter is necessary for the SDP; e.g., the binding element could read "At the time of Site Plan the Applicant will provide a Landscape Plan to include a continuous hedge and a berm at the northeast property line and adequate planting for screening of the surface parking areas at both the northeast and southwest perimeter of the site.
- Comments are necessary from transportation staff relative to parking provisions and the Blunt Road ROW and alignment, and from environmental staff regarding storm water management and the SDP General Note No. 3.
- 4. The Blunt Road frontage area of the project, as shown with the SDP, is significantly constrained. This should be addressed at the time of Site Plan.

SUPPLEMENTAL INFORMATION

MILES & STOCKBRIDGE P.C.

Casey L. Cirner 301.517.4817 ccirner@milesstockbridge.com

VIA HAND DELIVERY

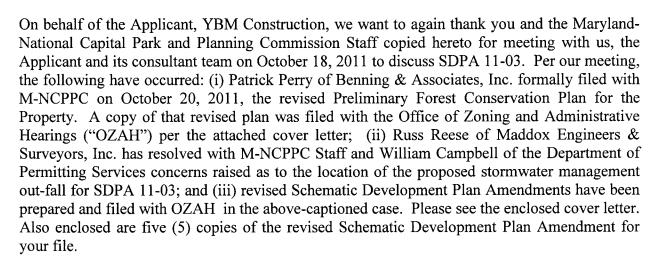
October 21, 2011

Elsabett Tesfaye Planning Area 3 Maryland-National Capital Park and Planning Commission 8787 Georgia Avenue Silver Spring, MD 20901

Re: SDPA 11-03

19815 Blunt Road, Germantown (the "Property")

Dear Ms. Tesfaye:



At our meeting you also requested that we provide you with information regarding the community meetings that have taken place regarding SDPA 11-03. Since SDPAs are filed with OZAH and not M-NCPPC, the application is not bound by the formal notice and meeting requirements set forth in the Manual of Development Review Procedures, Approved and Adopted 2007. Nonetheless over the seven (7) years we have been working on this project, we have held two noticed community meetings, the first was held on November 7, 2007 and the second on April 22, 2009.

We have also conducted meetings with individual members of the community. For example, we have met with Ken Steiding, owner of the confronting Kenwood Autobody and his legal counsel, Jim Clifford, Esquire. We have also met with representatives of the adjacent Germantown Mosque property. Since meeting minutes are not required under these circumstances, we have enclosed copies of the meeting notices and sign-in sheets. Further, any community members



who have expressed an interest in our project have been provided copies of the SDPA 11-03 application package and any revised plans. Please see the cc list below for references to those community members.

We understand that the Development Review Committee's review of the development proposed for the Property will be conducted at Site Plan. Therefore, please let us know at your earliest convenience that date that the Planning Board will conduct a public hearing on this matter.

As always, please do not hesitate to contact Steve or me with any questions or concerns.

Very truly yours,

asey L/Cirner

Enclosures

cc: <u>Without Enclosures</u>

Jon Carter, M-NCPPC Area 3 Supervisor

Ron Cashion, MNCPPC

Mary Jo Kishter, MNCPPC

Richard Weaver, MNCPPC

Ki Kim, MNCPPC

Ben Bashiri, YBM Construction

Russell Reese, Maddox

Caryn Williams, Maddox

Josh Maisel, Benning & Associates

Carl Starkey, Street Traffic Studies

Stephen J. Orens, Esquire

With Enclosures

Robert and Mary Ellen Elliott Kenwood Autobody c/o James R. Clifford, Esquire Jim Wilson, Wilson Tire & Service Goodyear Amma Najar, Germantown Mosque

NOTICE OF FILING & COMMUNITY MEETING

YBM, Inc. is pleased to announce the upcoming posting of the informational sign and filing of the schematic development plan amendment for the property located at:

19815 Blunt Road Germantown, Maryland 20876

(Behind Yuraku in the Fox Chapel Shopping Center)

For those of you who did or did not attend our last informational meeting on November 7, 2007, we will again be hosting a meeting to discuss the schematic development plan amendment, which we are submitting to the Office of Zoning and Administrative Hearings.

The meeting will be held at <u>7: 00 p.m. on Wednesday, April 22, 2009</u>, in the reception area of the Dentist Office located at 19731 N. Frederick Road, Germantown in the Fox Chapel Shopping Center.

Please R.S.V.P to the undersigned if you plan to attend.

Sincerely,

Ms. Casey L. Moore Miles & Stockbridge P.C. Attorneys for YBM, Inc. Phone: 301-517-4817

Fax: 301-762-0363

Email: cmoore@milesstockbridge.com



<u>ಲಿ</u>	Community Meeting Project: 19815 BL	9815 BLUNT RD. Meeting Location: 19731 FREDERICK RD.		Date: APRIL 22, 2009	
#	Name	Address	Community Association Affiliation (if applicable)	v to be party of record (ie. receive agency correspondence /testify at agency hearings)	1
	Ros Ecciott	11248 MINSTER TOWE DANS	MIDOLOGIODILIMANON	YES	U N
2	In Cashin	loy 5 Frabil Me #415	ſ	•	
ϵ	David Kabir				
4	LEGA (DABA)				1
5	Kaen Helinz				Γ
9	Anna 110 10	1982 Blunt Road)	I
7	Linda Novital	11238 Winstew Tune DR Middlebreak	M. Sales cook		T
8					T
6					Т
10					T
11					r
					٦

NOTICE OF COMMUNITY MEETING

YBM, Inc. is pleased to announce that it will be holding an informational meeting regarding the future development of:

19815 Blunt Road Germantown, Maryland 20876

(Behind Yuraku in the Fox Chapel Shopping Center)

The proposed schematic development plan amendment will be discussed and attendees will have the opportunity to comment on the plan prior to its submission to the Office of Zoning and Administrative Hearings.

The meeting will be held at 7:30 p.m. on Wednesday, November 7, 2007, in the reception area of the Dentist Office located at 19731 N. Frederick Road, Germantown in the Fox Chapel Shopping Center.

Please R.S.V.P to Connie Kaufman 301-762-1600 if you are able to attend.

Sincerely,

Ms. Casey L. Moore

Miles & Stockbridge P.C.

Attorneys for YBM, Inc.

Phone: 301-517-4817

Fax: 301-762-0363

Email: cmoore@milesstockbridge.com

Planning Department

onigomery County

OCT Z 1 2011

SIGN-IN Sheet

౦	Community Meeting Project: Lot	18, Plumgar	Meeting Location: Shopping Caler	Date: 11/07
#	Name	Address	Community Association Affiliation (if applicable)	V to be party of record (ie. receive agency correspondence /testify at
	BEN BASHIRI		yen mey	48CIC) 11Cal 11[25]
2	RECA THABAR		you me	
3	DAVE Kabir		You me	,
4	Robert Lowe	19525H GUNNERS BYNCH Rd GETMEN TOWN, MD 20876	Middle brock Connows CondomINIUMS	
Λ	NUSRAT SAMAL	11241 MINSTREL TUNE DR	Undellow House	
9	Ken Steiding	11440 Middlebacoll RD	Kenwood Jute Boly	h
7	Casey Moure	Miles + Stockbnage		7
∞	Steve Ovens	Miles + Spackbadge		
6	Russell Reese	Maclobx Inc		
9 [Antoine burno	11247 Henstell tune Dr. Sermantowsa MD 20876	Michala brook	

Tesfaye, Elsabett

Subject: Attachments: FW: SDPA 11-03, Blunt Road, Germantown

WSSC_Phase1_Approval.pdf

From: Cirner, Casey L. [mailto:ccirner@milesstockbridge.com]

Sent: Tuesday, January 31, 2012 1:20 PM

To: Tesfaye, Elsabett

Cc: Orens, Stephen J.; Russell Reese (rreese@maddoxinc.com); Patrick Perry

Subject: RE: SDPA 11-03, Blunt Road, Germantown

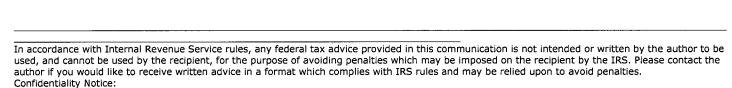
Elsabett,

You are welcome. To answer your questions below regarding water and sewer, I note the following:

The Subject Property is designated for public water and sewer in Water and Sewer Categories W-1 and S-1 (existing public service) respectively by the Montgomery County 10-year Comprehensive Water Supply and Sewerage Systems Plan. Attached is a letter from WSSC for Phase I approval of the connection of sewer service.

Please let me know if you need any additional information.

Thanks, Casey



This e-mail, including any attachment(s), is intended for receipt and use by the intended addressee(s), and may contain confidential and privileged information. If you are not an intended recipient of this e-mail, you are hereby notified that any unauthorized use or distribution of this e-mail is strictly prohibited, and requested to delete this communication and its attachment(s) without making any copies thereof and to contact the sender of this e-mail immediately. Nothing contained in the body and/or header of this e-mail is intended as a signature or intended to bind the addressor or any person represented by the addressor to the terms of any agreement that may be the subject of this e-mail or its attachment(s), except where such intent is



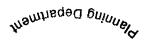
Washington Suburban Sanitary Commission

14501 Sweitzer Lane • Laurel, Maryland 20707-5902

COMMISSIONERS
Gene W. Counihan, Chair
Joyce Starks, Vice Chair
Prem P. Agarwal
Antonio L. Jones
Hon. Adrienne A. Mandel
Dr. Roscoe M. Moore, Jr.

GENERAL MANAGER Jerry N. Johnson

November 30, 2009



Mr. Ben Bashiri YBM Construction 604 S. Frederick Avenue, Suite 415 Gaithersburg, MD 20877



7107 6 1 77

Re: Phase I Letter of Findings, WSSC Project No. DA5098Z10, Plumgar

Dear Mr. Bashiri:

A hydraulic planning analysis has been completed on the Plumgar project. The project has been conceptually approved. Please refer to the enclosed 200'-scale sketch along with the summary table and list of conditions included in this letter, which provide the results of our analysis.

HYDRAULIC SUMMARY TABLE	
Proposed Development: 41,500 sq	t of office
200-ft Sheet:227NW11	
SEWER	
WWTP Service Area: Blue Plains	
Sanitary Sewer Service Status:	
Mini-Basin Number: 15-045	

The following is a list of conditions that apply to this project and must be met before a Systems Extension Permit (SEP) will be issued.

ASSESSMENT PAYOFF REQUIRED

The property to be developed has an existing benefit assessment. This project will not be granted a System Extension Permit until the existing assessment balance is paid. If paid by May 31, 2010 the amount required is \$933.11. Assessment payoff should be made immediately if plat is recorded before the System Extension Permit is granted.

SANITARY SEWER CONDITIONS

REQUIRED SANITARY SEWER MAIN SIZES

All sewers are to be 8-inch diameter gravity sewer.

Mr. Ben Bashiri YBM Construction RE: DA5098Z10 November 30, 2009 Page 2

SERVICE DEPENDENT ON OTHER CONSTRUCTION

Sewer service is dependent on project number DA3388Z02 being constructed and placed into service. Construction of DA3388Z02 has been completed but the project has not been released for service. For more information, please contact Mr. Wayne Black, Development Project Manager, at 301-206-8751.

CONNECTION AND ON-SITE CONDITIONS

MINIMIZE CONNECTION LENGTHS

The length of all connections should be minimized.

The next step in the process is Phase 2, Review for System Integrity. Your submission package should include the Review for System Integrity Checklist and all checklist items, including the review fee. The plans must be prepared per WSSC CADD Standards and in accordance with the Pipeline Design Manual, Standard Details, and the General Conditions and Standard Specifications of WSSC. Should you want to schedule a pre-design meeting, please contact Paul Bonaccorsi (301-206-8750, PBonacc@wsscwater.com).

If you have any questions or concerns, please feel free to contact me at 301-206-8816 or hdesai@wsscwater.com.

Sincerely,

Hansa Desai

H ller

Principal Hydraulic Engineer Development Services Group

HSD:jtn

Enclosure

cc: Maddox Engineers & Surveyors – Ms. Caryn Williams

Montgomery County Government – Department of Environmental Protection –

Mr. Alan Soukup

