

Item #7



THE MARYLAND-NATIONAL CAPITAL PARK AND PLANNING COMMISSION  
Office of the Chairman, Montgomery County Planning Board

M E M O R A N D U M

**DATE:** February 4, 2005  
**TO:** Montgomery County Planning Board  
**FROM:** Catherine Conlon  
Development Review Division  
(301) 495-4542  
**SUBJECT:** Informational Maps for Subdivision Items on the  
Planning Board's Agenda for February 10, 2005.

---

Attached are copies of plan drawings for item #06, #07 and #08. These subdivision items are scheduled for Planning Board consideration on February 10, 2005. The items are further identified as follows:

Agenda Item #06 - Preliminary Plan 1-04062  
Longwood

Agenda Item #07 - Preliminary Plan 1-05037  
Kemp Mill Farms

Agenda Item #08 - Preliminary Plan 1-05036  
Whetstone Run

Attachment

# KEMP MILL FARMS (1-05037)



Map compiled on October 07, 2004 at 11:25 AM : Site located on base sheet no - 215NW01

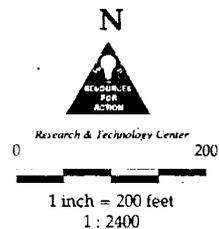
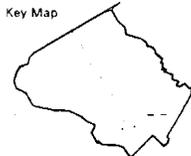
## NOTICE

The planimetric, property, and topographic information shown on this map is based on copyrighted Map Products from the Montgomery County Department of Park and Planning of the Maryland -National Capital Park and Planning Commission, and may not be copied or reproduced without written permission from M-NCPPC.

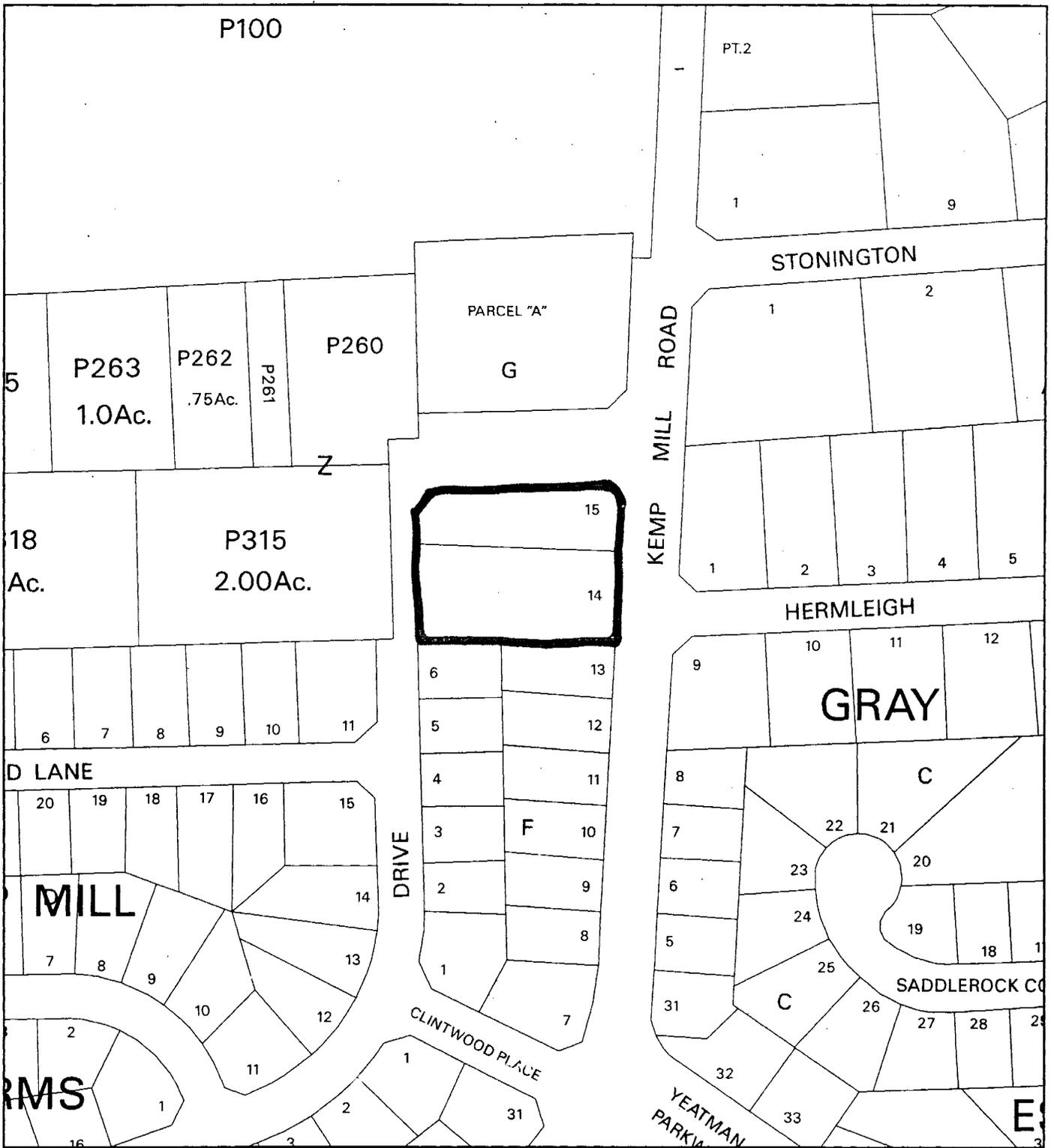
Property lines are compiled by adjusting the property lines to topography created from aerial photography and should not be interpreted as actual field surveys. Planimetric features were compiled from 1:14400 scale aerial photography using stereo photogrammetric methods.

This map is created from a variety of data sources, and may not reflect the most current conditions in any one location and may not be completely accurate or up to date. All map features are approximately within five feet of their true location. This map may not be the same as a map of the same area plotted at an earlier time as the data is continuously updated. Use of this map, other than for general planning purposes is not recommended. - Copyright 1998

Key Map



# KEMP MILL FARMS (1-05037)



Map compiled on October 07, 2004 at 11:22 AM | Site located on base sheet no - 215NW01

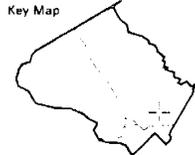
## NOTICE

The planimetric, property, and topographic information shown on this map is based on copyrighted Map Products from the Montgomery County Department of Park and Planning of the Maryland-National Capital Park and Planning Commission, and may not be copied or reproduced without written permission from M-NCPPC.

Property lines are compiled by adjusting the property lines to topography created from aerial photography and should not be interpreted as actual field surveys. Planimetric features were compiled from 1:14400 scale aerial photography using stereo photogrammetric methods.

This map is created from a variety of data sources, and may not reflect the most current conditions in any one location and may not be completely accurate or up to date. All map features are approximately within five feet of their true location. This map may not be the same as a map of the same area plotted at an earlier time as the data is continuously updated. Use of this map, other than for general planning purposes is not recommended. - Copyright 1998

Key Map



N



Research & Technology Center

0 200



1 inch = 200 feet  
1 : 2400

