

MCPB Item No. 12 Date: 07/11/13

Woodmont View, Limited Site Plan Amendment, 82009001A

PA Parag Agrawal, Senior Planner, parag.agrawal@montgomeryplanning.org, 301-495-4621

PAK Robert Kronenberg, Acting Area 1 Division Chief, robert.kronenberg@montgomeryplanning.org, 301-495-2187

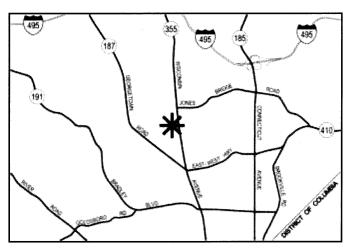
Completed: 06/27/2013

Description

Limited Site Plan Amendment No.82009001A: Woodmont View

Request to amend Site Plan: 820090010 to waive the parking requirement for commercial uses, modify the recreation facilities and modify the building elevation elements

Staff Recommendation: Approval with Conditions Applicant: Duball Battery, LLC Date Submitted: 05/06/2013



Summary

The Applicant, Duball Battery, LLC, seeks approval of a site plan amendment application to waive the project's commercial parking requirements and to modify the recreation facilities and the building elevations. The Applicant is also proposing minor changes to the building footprint. The originally approved project's development program provided 101 on-site parking spaces, including residential and non-residential spaces. Through this site plan amendment application, the Applicant requests a waiver to eliminate the dedicated non-residential parking spaces and reduce the total number of parking spaces provided for the development from 101 spaces to 83 spaces.

Recommendation and Conditions

Staff recommends approval of Site Plan Amendment No. 82009001A, Woodmont View including a commercial parking waiver. All conditions of approval from Site Plan No. 820090010 remain in full force and effect, except as amended below:


- 1. The minimum number of on-site parking spaces provided for the development will be 83, and the development will not have any dedicated non-residential parking spaces.
- 2. The Applicant must meet the square footage requirements for all of the applicable recreational elements and demonstrate on the certified Site Plan that each element is in conformance with the approved M-NCPPC Recreation Guidelines. The development must provide sitting areas, an exercise room and an indoor community space.
- 3. The subject property is within the Bethesda-Chevy Chase (BCC) school cluster. The Applicant must make a school facilities payment to the Montgomery County Department of Permitting Services at the high school level at the multifamily unit rates for all units for which a building permit is issued. The timing and the amount of payment will be in accordance with Chapter 52 of the Montgomery County Code. The APF review, exclusive of the school test, for this development will remain valid for 85 months from the date of mailing of the Planning Board Resolution for the Site Plan No. 820090010 dated September 14, 2009.
- 4. Revise the building footprint in accordance with the submitted sheet no. 1.0 dated 06/12/2013. Building setbacks as approved by Site Plan No. 820090010 will not be altered.
- Revise the building façade elements in accordance with the submitted sheet no. 2.0 dated 06/12/2013. The massing and height of the building on the previously approved site plan submission must be maintained. The façade elements will be substantially similar to the elevations that were previously approved.

I. SITE DESCRIPTION

A. Vicinity

The subject property is located at the northwest corner of the intersection of Woodmont Avenue and Battery Lane, at the northern edge of the Bethesda Central Business District. The site is adjacent to the Glenwood apartment building to the west, and the National Institute of Health (NIH) to the north. Across Woodmont Avenue to the east is the site of 8300 Wisconsin Avenue proposed development. Across Battery Lane to the south is an existing apartment building. A public parking garage is located on the west side of Woodmont Avenue, approximately 300 foot from the site.





Intersection of Woodmont Avenue and Battery Ln.

Apartment building on Battery Lane

B. Site Analysis

Figure1: Vicinity Map

The subject site has a gross tract area of 22,618 square feet (.52 acre) and is zoned PD-75. The site has approximately 60 feet of frontage on Battery Lane and 340 feet of frontage along Woodmont Avenue, and is rectangular in shape. The site is currently occupied by a one-family detached home on the northern end of the property that will be retained as a philanthropic organization (the Children's Inn as per Special Exception S-2740), and a three-story building on the southern end of the lot that will be demolished. There are no environmental features or forests on-site.





Three story office building as seen from Battery Lane

The Children's Inn as seen from Woodmont Avenue

II. PROJECT DESCRIPTION

A. Previous Approvals

Local Map Amendment G-636, approved by County Council on December 12, 1989, changed the R-60 Zone of the property to the C-T zone.

<u>Site Plan No. 820020260</u> approved by the Planning Board on March 21, 2002 allowed for one-family dwelling in the C-T zone.

<u>Local Map Amendment G-808</u>, approved by the County Council on March 30, 2004, reclassified the site from the C-T zone to the PD-75 zone. The development proposal was for 10 townhouses designed to match the architectural appearance of the existing one-family house, built at the northern end of the property.

<u>Development Plan Amendment (DPA 06-01</u>), approved by County Council on April 24, 2007, approved an eight-story, 46 unit, mixed-use building, including 8 MPDUs, and a restaurant, and the retention of the existing one-family, detached home on the northern end of the property. The total number of units approved was 47, including the existing house. (Appendix 1).

<u>Special Exception S-2740</u>, approved by the Board of Appeals on March 27, 2009, for an extended-stay multi-family residence to house up to five families (Children's Inn) located in the northern portion of the site.

<u>Site Plan No. 820090010</u> approved by the Planning Board on July 23, 2009 allowed the development of 46-unit multi-family building and a 3,200 square foot ground floor restaurant, and an existing one-family

home to remain on the site. The approval allowed the maximum of 47 dwelling units, including 8 MPDUs (17 percent). The development was to provide 101 parking spaces in three levels of underground parking. The building height was limited to a maximum of 79 feet 4 inches as approved by DPA 06-1. The vehicular access to the front of the building was provided via a drop-off/ pick-up loop at Woodmont Avenue, and to the rear via a driveway located on a 20 foot wide shared access easement between the subject site and the adjoining property to the west. (Appendix 2)

<u>Development Plan Amendment (DPA 10-2)</u>, approved by the County Council on October 19, 2010 amended DPA 06-1, by allowing a maximum building height of 90 feet, by including 19 percent (9 MPDUs) and by specifying a maximum building coverage of 60.5 percent (Appendix 3). The Planning Board recommended approval of DPA 10-2 on July 15, 2010.

B. Proposal

The applicant requests four modifications to the previously approved site plan. The four modifications are:

1. Modify the number of parking spaces provided for the mixed-use building. Consistent with the County Code requirements, the development is required to provide 92 parking spaces, including 60 residential parking spaces and 32 non-residential parking spaces. The originally approved project's development program provided 101 on-site parking spaces. In reviewing the operations for the building's proposed uses, the Applicant has determined that the parking originally allocated for the restaurant space results in inefficiencies for the overall building. As currently approved, the commercial spaces allocated for the restaurant requires attendant parking that, in turn, negatively impacts the efficiency for self-parking and the retrieval of vehicles for the building's residents.

The Applicant requests an amendment to eliminate the dedicated commercial parking spaces and convert reserved restaurant parking spaces to standard parking spaces. The total overall parking for the development will be reduced from 101 spaces to 83 spaces. Seven parking spaces will be dedicated for the Children's Inn and 76 parking spaces will be reserved for the multi-family units. The development will not have any dedicated non-residential parking spaces. The parking modification will not necessitate any structural modifications to the approved building.

2. The Applicant requests the flexibility to eliminate the rooftop pool and Jacuzzi and to relocate the exercise room on the second floor of the mixed-use building. The community room is located on the ninth floor of the building. As per the project certified site plan approved on January 13, 2011, both the community room and the exercise room were located on the ninth floor.

| | Tots | Children | Teens | Adults | Seniors |
|-------------------------|--------------|---------------------|-------|--------|---------|
| | | | | | |
| SFD | 10 | 20 | 22 | 85 | 8 |
| MF (Hi-Rise) | 4 | 4 | 4 | 77 | 46 |
| Demand for | Woodmont Vi | iew Property (Requi | red) | | |
| SFD 1 | .10 | .20 | .22 | .85 | .08 |
| MF (Hi-Rise) | 1.84 | 1.84 | 1.84 | 35.42 | 21.16 |
| Total | 1.94 | 2.04 | 2.06 | 36.27 | 21.24 |
| Supply for W | oodmont Viev | w Property (As Ame | nded) | | |
| Sitting Areas | 3.00 | 3.00 | 4.50 | 15.00 | 6.00 |
| Indoor | .19 | .31 | .62 | 10.88 | 8.50 |
| Community | | | | | |
| Conner | | | | | |
| Space | .19 | .20 | .62 | 10.88 | 8.50 |
| - | .19 | | | | |
| Indoor Exercise Room | | | | | |

Table 1: Recreation Calculations as per the M-NCPPC Recreation Guidelines (As Amended):

3. The Applicant requests to refine the building elevations. The building façade will have a clearly defined base, middle and top. The tripartite design will be reinforced by rich building materials such as granite and cast stone at the base, brick and cast stone detailing in the middle, as well as a clearly defined cornice at the top. The massing and height of the building on the previously approved site plan submission must be maintained. The façade elements will be substantially similar to the elevations that were previously approved. The revised building Woodmont View elevation is shown in Figure 3 on page 7.



Figure 2: Woodmont View Elevation as Approved per Site Plan 820090010



Figure 3: Woodmont View Elevation as Amended per Site Plan 82009001A

4. The Applicant requests to revise the building footprint in accordance with further completion of architectural programing. The building setbacks as approved by Site Plan No. 820090010 will not be altered. The revised building floor plan is shown in Figure 4 below.

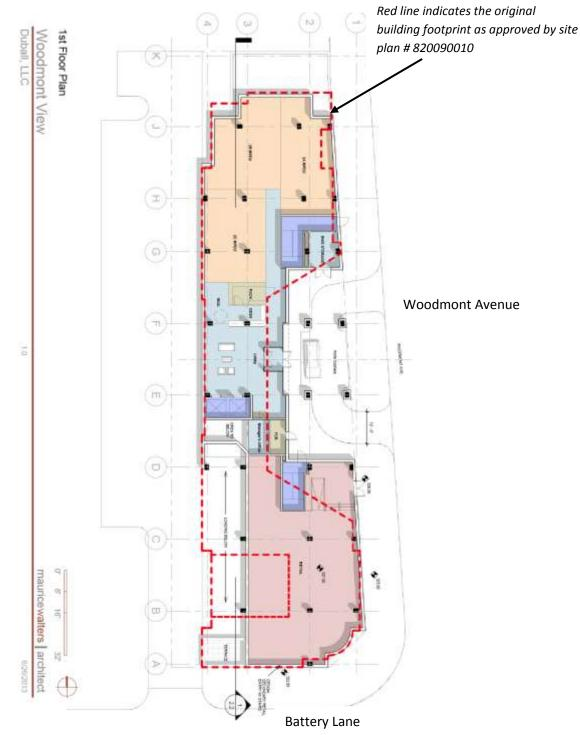


Figure 4: Woodmont View First Floor Plan

III. PROJECT ANALYSIS

A. Master Plan

The subject property lies within the 1994 Bethesda CBD Sector Plan and the 2006 Woodmont Triangle Amendment boundary. The proposed development meets several of the objectives and the recommendations of the 1994 Sector Plan and the Woodmont Triangle Amendment by increasing the amount of housing near the Metro Station and helping to provide a northern gateway to the Woodmont Triangle. The Woodmont Triangle Amendment envisions the area as a vibrant, urban and a mixed-use neighborhood. In support of that vision, the Applicant seeks to eliminate the on-site non-residential parking spaces and encourage pedestrian activity in the neighborhood. This Application is consistent with the recommendations of the Bethesda CBD Sector plan and the Woodmont Triangle Amendment.

B. Transportation and Circulation

The proposed amendment will not negatively impact vehicular and pedestrian traffic. The Applicant requests a waiver to eliminate dedicated non-residential parking spaces and reduce the number of parking spaces provided from 101 spaces to 83 spaces. The requested parking reduction will positively impact the neighborhood by encouraging more pedestrian activity in the area.

C. Adequate Public Facilities

The subject property is within the Bethesda-Chevy Chase (BCC) school cluster. In July, 2009 when the site plan for this development was approved, the BCC school cluster was in moratorium and the Planning Board agreed to make the APF finding for school capacity prior to building permit release unless the school moratorium is no longer in effect. The BCC school cluster in no longer in moratorium. The residential development approved in the BCC cluster is required to make a school facility payment at the high school level.

Other APF findings are adequate as conditioned. The validity period will remain valid for the standard period of time after approval.

D. Development Standards

The proposed amendment seeks to alter the parking and recreation standards approved with the original site plan.

Parking Standards

The on-site parking reduction seeks to reduce the previously approved 101 parking spaces to 83 parking spaces by eliminating the onsite non-residential parking spaces. Consistent with the County Code requirements, the development is required to provide 92 parking spaces, including 60 residential parking spaces and 32 non-residential parking spaces. The Applicant is proposing to provide eight fewer parking spaces (approximately 9 percent reduction) than the County Code requirements. The proposed mixed-use building will provide 76 on-site multi-family residential spaces and seven on-site spaces will

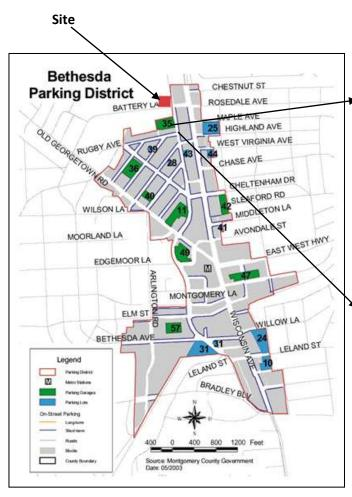
be provided for the Children's Inn.

The Woodmont View development is not within the Bethesda Parking Lot District (PLD) as shown in figure 5 on page 11 of this report. However, the parking reduction requested through this amendment will encourage more pedestrian activity in the area. The nearest public parking garage, the Woodmont Avenue/ Rugby Avenue Public Parking Garage (Montgomery County Garage 35), is located approximately 300 foot from the site, on the west side of Woodmont Avenue, north of Rugby Avenue. Garage 35 has a parking capacity of 496 vehicles, including nine handicap accessible spaces, and is served by vehicular access on both Woodmont Avenue and Rugby Avenue. Pedestrian access to Garage 35 is provided along Woodmont Avenue. The presence of adequate sidewalks and a pedestrian crossing signal, between the Site and pedestrian entrance to Garage 35, provide a safe, accessible, and direct route between the off-site garage and Woodmont View development.

Section 59-E-4.5 of the Montgomery County Zoning Ordinance allows a waiver of parking requirements. The Director or the Planning Board may waive any requirement in the Article 59-E, Off-Street Parking and Loading, and in conjunction with reductions may adopt reasonable requirements above minimum standards. Staff supports the site plan amendment to reduce the on-site parking spaces from 101 spaces to 83 spaces by waiving the non-residential parking requirement.

Recreation Standards

The Applicant requests the flexibility to eliminate the rooftop pool and Jacuzzi and to relocate the exercise room on the second floor of the mixed-use building. Even after eliminating the rooftop pool and Jacuzzi facilities, the development meets the adequate recreation facilities standards per the M-NCPPC Recreation Guidelines as shown in Table 1 on page 6 of this report. Battery Lane Park is located approximately 800 foot west from the subject property and is also easily accessible to the Woodmont View development residents. Staff supports the Applicant's request for flexibility to eliminate the rooftop pool and Jacuzzi facilities and to relocate the exercise room on the second floor of the building.





Woodmont Avenue/ Rugby Ave. Public Parking Garage



Adequate sidewalks exists along Woodmont Avenue

Figure 5: Bethesda Parking Lot District

D. Environmental Review

The proposed amendments are within the originally approved Level of Disturbance and do not impact the existing FFCP approval.

IV. COMMUNITY OUTREACH

The Applicant has met all proper signage, noticing, and submission meeting requirements. Notice of the subject amendments was sent to all parties of record on April 29, 2013. Staff has not heard from any neighboring property owner. There is no evidence of concern or objection.

V. CONCLUSION

Staff recommends approval of Limited Site Plan Amendment with conditions. The proposed modifications to the site plan do not alter the overall design character of the development in relation to the original approval and the site remains compatible with existing and proposed development adjacent to the site. The location of buildings and structures, vehicular and pedestrian circulation, open space, landscaping and lighting remain adequate, safe and efficient. The Site Plan Amendment is in conformance with the Development Plan Amendment (DPA 10-2), Bethesda CBD Sector Plan and the Woodmont Triangle Amendment.

VI. ATTACHMENTS

- 1. Development Plan Amendment (DPA 06-01) adopted by the County Council on April 24, 2007
- 2. Planning Board Resolution for Site Plan # 820090010 reviewed on July 23, 2009
- 3. Development Plan Amendment (DPA 10-2) adopted by the County Council on October 19,2010
- 4. Woodmont View property circulation plan
- 5. Property Floor Plans, Elevation and Section as amended

Attachment 1

| Resolution 1 | No.: <u>16-98</u> |
|--------------|-------------------|
| Introduced: | April 24, 2007 |
| Adopted: | April 24, 2007 |

COUNTY COUNCIL FOR MONTGOMERY COUNTY, MARYLAND SITTING AS A DISTRICT COUNCIL FOR THAT PORTION OF THE MARYLAND-WASHINGTON REGIONAL DISTRICT WITHIN MONTGOMERY COUNTY, MARYLAND

By: County Council

SUBJECT: <u>APPLICATION DPA 06-1 FOR DEVELOPMENT PLAN AMENDMENT OF G-808</u>, <u>Previously Approved by the Council on March 30, 2004</u>; Stephen Z. Kaufman, Esquire, <u>Heather Dlhopolsky, Esquire, and Debra S. Borden, Esquire, Attorneys for the Applicants,</u> <u>Laurence Lipnick and Battery Lane, LLC; OPINION AND RESOLUTION ON</u> <u>APPLICATION; Tax Account Nos. 03379057 and 03379068</u>.

OPINION

Applicants Laurence Lipnick and Battery Lane, LLC (a/k/a "Woodmont View"), filed Development Plan Amendment 06-1, on July 20, 2005, seeking to amend the development plan approved by the Council on March 30, 2004 in LMA G-808. That Council Resolution (No. 15-563) reclassified 21,101 square feet of land located at 4811 Battery Lane, Bethesda to the PD-75 (Planned Development) Zone and accepted Applicants' former plan to develop the property with 10 townhomes and an existing single-family, detached home. Applicants' present plan (*i.e.*, DPA 06-1) would instead develop the subject site with an eight-story (79 feet, 4 inches in height), 46 unit, mixed-use condominium, including eight moderately priced dwelling units (MPDUs) and a restaurant. The existing single-family, detached home on the northern end of the property (Mr. Lipnick's residence) would also be retained, but the existing four-story office building on the southern extreme of the property would be demolished.

The subject property (designated the "Trunnell property" in the 1994 Bethesda CBD Sector Plan) is part of Lot 48, Block 2, Northwest Park, Plat No. 134, and is bounded by Woodmont Avenue to the east,

DPA 06-1 Page 2.

Resolution No.: 16-98

Battery Lane to the south, the "Aldon" property¹ (Lot 22, Block 2) to the west, and the National Institutes of Health to the north.

The application for the development plan amendment was reviewed by the Alternative Review Committee (ARC), pursuant to Zoning Ordinance §59-D-1.61(a), and the ARC found that it was not financially feasible to develop the property with eight MPDUs on site, unless bonus height and density were permitted, as requested by Applicants. Technical Staff of the Maryland-National Capital Park and Planning Commission (M-NCPPC) and the Montgomery County Planning Board ("Planning Board") considered the application and both recommended approval, including the bonus height and density sought by Applicants. Because the changes to the development plan sought by Applicants were substantial, the Planning Board forwarded the matter to the Office of Zoning and Administrative Hearings (OZAH) for a public hearing.

That hearing was held on January 29, February 23 and March 9, 2007. The only opposition was presented by Jim Humphrey, Chair of the Planning and Land Use Committee of the Montgomery County Civic Federation (MCCF). The primary basis for MCCF's opposition was the request for height 14.3 feet above the 65 foot height limit recommended in the *1994 Bethesda CBD Sector Plan* for the Battery Lane District. On April 6, 2007, the Hearing Examiner filed his Report and Recommendation, recommending approval of the development plan amendment. To avoid unnecessary detail in this Resolution, the Hearing Examiner's Report and Recommendation, is incorporated herein by reference. Based on its review of the entire record, the District Council finds that the application does meet the standards required for approval of the requested development plan amendment, for the reasons set forth by the Hearing Examiner.

The subject site has approximately 60 feet of frontage with Battery Lane and 340 feet of frontage along Woodmont Avenue. The site has a gross tract area of 22,618 square feet (52% of an Acre) because Applicants acquired 1,517 square feet of excess Woodmont Avenue right-of-way (ROW) from the County

¹ The Aldon property is called that because it is run by Aldon Management, but it is referred to as "Site 1" in the 1994 Sector Plan and occasionally as the "Brown" property, because that is the surname of the current owners.

Resolution No.: <u>16-98</u>

on September 13, 2004, *i.e.*, prior to this application. Applicants dedicated 596 square feet of Battery Lane ROW to the County on July 24, 2002. The site is rectangular in shape, and the topography slopes down from east to west. There are no natural resources (wetlands, streams, flood plains or forest) on the property. The public utilities (water and sewer) serving the property have adequate capacity to handle the proposed development. There is also an existing public storm drain on the adjoining property, which has adequate capacity to take storm water runoff away.

In the 1954 Regional District zoning, this area was zoned R-60. In 1958, the R-60 Zone was reaffirmed as part of the countywide comprehensive zoning. On December 6, 1977, SMA G-20 reaffirmed the R-60 Zone. On December 12, 1989, Local Map Amendment G-636 changed the R-60 Zone to the C-T Zone. That change was reaffirmed on October 11, 1994, in SMA G-711. On March 30, 2004, Local Map Amendment G-808 reclassified the subject site to the PD-75 (Planned Development) Zone in Council Resolution No. 15-563.

The surrounding area must be identified in a floating zone case so that compatibility can be evaluated properly. The "surrounding area" takes into account those areas that would be most directly affected by the proposed development. In the present case, the Hearing Examiner appropriately adopted the definition of the surrounding area accepted by the Council in LMA G-808:

extend[ing] out from the intersection of Battery Lane and Woodmont Avenue to the Battery Lane Urban Park to the west, Norfolk Avenue and Cheltenham Drive to the south, Wisconsin Avenue to the east and the National Library of Medicine on the National Institutes of Health (NIH) campus to the north.

Surrounding the subject site are properties zoned R-60, R-10, R-10/TDR and CBD. The land use and zoning pattern for the area reflects a mix of residential, commercial and institutional land uses. North of the subject property is R-60 zoned land surrounding the Library of Medicine on the grounds of NIH. Confronting to the east and southeast are uses in the CBD-1 Zone, including a hotel on the site of a proposed 200 unit condominium building, known as 8400 Wisconsin Avenue (owned by "Crimson 8400 Bethesda, DPA 06-1 Page 4.

Resolution No.: <u>16-98</u>

LLC"). Confronting to the south and adjoining to the west are multi-family residential buildings in the R-10 and R-10/TDR Zones. These buildings range in height from three to five stories. Further to the west is the Battery Lane Urban Park operated by M-NCPPC. There is also a parking garage south of Battery Lane, within this area.

Pursuant to Code § 59-D-1.11, development in the PD-75 Zone is permitted only in accordance with a development plan that is approved by the District Council when the property is reclassified to the PD-75 Zone or upon approval of an amendment to that development plan pursuant to Code §-D-1.7. The land use plan (Exhibit 78(b)) is a required part of the development plan, and it is entitled "Alternative Amendment To Development Plan" in this case. It shows the proposed locations of all structures, as well as additional information regarding the planned development, both in diagram and textual form. The Development Plan and the Land Use Plan that constitutes one of its primary parts are binding on the Applicants except where particular elements are identified as illustrative or conceptual. Illustrative elements may be changed during site plan review by the Planning Board, but the binding elements (*i.e.*, those used in evaluating compatibility and compliance with the zone) cannot be changed without a separate application to the District Council for an additional development plan amendment.

Binding Elements{ TC "B. Development Plan & Binding Elements" \f C \l "2" }

The textual binding elements here include the following:

- 1. The maximum number of dwelling units will be 47, including 17% MPDUs (or 8 MPDUs).
- 2. The building height is proposed for 79 feet 4 inches measured from the adjoining curb grade along Woodmont Avenue to the highest point of the main roof slab (the roof area covering the major area of the building excluding mechanical, access, elevator penthouses, and decorative gables) with final height measurement subject to review and adjustment by the Planning Board at site plan approval.
- 3. The minimum setbacks will be 0 feet for the front yards on Woodmont Avenue and Battery Lane, 11.5 feet for the side yard to the west, and 40.5 feet for the rear yard from the existing building at the north property line.
- 4. The minimum green space will be 30% of the gross tract area.

- 5. All green areas (including the active/passive recreation rooftop green area) for the condominium building will be accessible to all residents of the condominium building.
- 6. The maximum building coverage will be 60% of the site area.
- 7. The minimum number of parking spaces for the residential units will be 54, and the number of parking spaces required for the commercial use will comply with the Zoning Ordinance.
- 8. This property is subject to a Common Driveway Agreement recorded at Liber 26425, Folio 122 among the Land Records of Montgomery County. The Common Driveway Agreement sets forth the agreement between the applicant and the adjacent property owner to share certain portions of their respective properties for mutual ingress and egress from Battery Lane in order to achieve more efficient, convenient, and safer access to both properties.
- 9. Applicant shall submit a revised Stormwater Management Concept Plan to be approved prior to site plan.
- 10. The Street commercial space in the planned building will be occupied by a "Quality Restaurant" as described in the Institute of Transportation Engineers (ITE) Trip Generation Manual, 7th Edition, page 1703, not by any more intensive commercial use (*i.e.* one producing more peak hour traffic).

The District Council finds that the development plan submitted with this application satisfies all the

requirements for a development plan under Code §59-D-1.61(a)-(e). Each of the required findings is

addressed below.

§59-D-1.61(a): consistency with master plan and other County policies.

There are two applicable Master Plan documents, the July 1994 Bethesda CBD Sector Plan, and the

March 2006 Woodmont Triangle Amendment to the Bethesda CBD Sector Plan. As observed by M-

NCPPC's Community-Based Planning Division (Exhibit 25, Attachment 4):

and the second second second second second second

... The current proposal meets several of the objections and recommendations of the 1994 Sector Plan in that it increases the amount of housing near Metro and helps provide a northern gateway to the Woodmont Triangle. Together with the proposed development across Woodmont Avenue, the 8400 Wisconsin project, two high-rise residential developments would frame the northern entrance to Bethesda along Woodmont Avenue. The proposal provides eight moderately priced dwelling units on site, adding to the 25 proffered by the 8400 Wisconsin Avenue project, and furthering one of the main goals of the Woodmont Triangle Amendment to the 1994 Sector Plan.

DPA 06-1 Page 6.

Resolution No.: 16-98

Technical Staff notes that the proposal also conforms to many of the urban design guidelines in the Sector Plan (pp. 92-94), including streetscape development, building orientation towards both Woodmont Avenue and Battery Lane, vehicular access and off-street parking, hidden underground. The proposal offers attractive architectural features, including rooflines that are compatible with adjacent development and the existing dwelling on the property. Exhibit 25, p. 6.

The Land Use Maps on page 27 of the 2006 Amendment propose a land use of "High-rise or Garden Apartments" for the subject site, evidencing the fact that the Sector Plan Amendment did not intend to preclude an eight-story residential building on the site, as long as it qualifies for the bonus height by the inclusion of on-site MPDUs. Code §59-C-7.14(c)(3) requires projects in the PD Zones with a residential density of more than 28 dwelling units per acre to have a minimum of 12.5% MPDUs, and Section 59-C-7.14(c) permits a development in the PD Zone to exceed the density specified for the PD density category (in this case PD-75) "to accommodate the construction of Moderately Priced Dwelling Units."

Although a 65 foot height limit is recommended for the area of the subject site by the Sector Plan and its 2006 Amendment, the 2006 Amendment also expressly recognizes that recommended height limits may be exceeded to allow the inclusion of MPDUs. As stated on page 10 of the 2006 Amendment,

Mixed-use projects with moderately priced dwelling units (MPDUs) on-site can achieve the greater height and density allowed in the respective zones as specified in this Amendment, but at a FAR no greater than the maximum allowed in the Zoning Ordinance.

The almost identical statement can be found on page 21 of the 2006 amendment:

Mixed-use projects with MPDUs on-site may achieve a greater height and density than allowed in the 1994 Sector Plan as specified in this Amendment, but no greater than the maximum in the Zoning Ordinance.

The Zoning Ordinance also expressly permits additional height and density in proportion to the MPDUs provided on site, as long as the ARC determines, as it has here, that the addition of MPDUs would not be financially feasible within the base limits prescribed by the Zoning Ordinance. Code §59-D-1.61(a).

Resolution No.: 16-98

Since Applicants are providing 17% MPDUs, they are permitted by Code §25A-5(c)(3) to obtain a bonus density and height of 22%. Applying that bonus percentage to the height and density limits, yields a permitted height of 79.3 feet and a permitted density of 47 dwelling units, exactly what Applicants seek in the subject case. The District Council therefore finds that the 65 foot height limit contained in both the 1994 Sector Plan and its 2006 Amendment for the subject site does not prohibit the 79.3 foot structure proposed here.

The 2006 Woodmont Triangle Amendment also encourages the location of first-floor retail in the Woodmont Triangle area. This sentiment is reiterated explicitly in one of the "Urban Design Guidelines" on page 15 of the Plan Amendment, which recommends that developments:

• Provide street-oriented retail, restaurants, and other street animating uses on the first floor of buildings located along streets such as Norfolk Avenue and Cordell Avenue.

Thus, the inclusion of a street-level restaurant, as planned for the eight-story building in this case, is perfectly consistent with the amended Sector Plan.

The County's Annual Growth Policy (AGP) and the Adequate Public Facilities Ordinance (APFO) require a review of the availability of adequate public facilities for any proposed development. The evidence is that the subject site will be supplied by ample water and sewer service; that there is adequate school capacity under the AGP schools test; and that the development comports with Local Area Transportation Review standards.

The District Council concludes that the proposed development plan will be in substantial compliance with the use and density indicated in the Master Plan and will not conflict with any other applicable county plan or policy.

DPA 06-1 Page 8.

<u>§59-D-1.61(b): purposes, standards and regulations of the zone; safety, convenience</u> and amenity of residents; and compatibility with adjacent development.

The requirements for the PD-75 Zone are found in Code §59-C-7.1. PD (Planned Development) zones are a special variety of floating zone with performance specifications integrated into the requirements of the zone. These zones allow considerable design flexibility if the performance specifications are satisfied. The applicant is not bound to rigid design specifications, but may propose site-specific criteria, within the parameters established for the zone, for elements such as setbacks, building heights and types of buildings, all of which must be spelled out on a development plan.

The lengthy purpose clause for the PD-75 Zone (as well as the other PD Zones) is found in Code §59-C-7.11. Generally, it is the purpose of the Zone to implement the general and master plans by permitting "unified development consistent with densities proposed by the master plans." Development in the PD Zones should be "so designed and constructed as to facilitate and encourage a maximum of social and community interaction and activity among those who live and work within an area and to encourage the creation of a distinctive visual character and identity for each development." It is intended to produce a "coordinated mixture of residential and convenience commercial uses . . . and encourage a broad range of housing types...." It is also a purpose of the PD Zones to take advantage of open space and trees, enabling them to function "as places for relaxation, recreation and social activity." The purpose clause also encourages large scale developments and creation of "pedestrian circulation networks, separated from vehicular roadways . . . [which will] minimize reliance upon the automobile as a means of transportation." Finally, it is the purpose of the PD Zones "to achieve a maximum of safety, convenience and amenity for both the residents ... [and their neighbors], and to assure compatibility and coordination of each development with existing and proposed surrounding land uses."

As discussed above, the proposed development will be in substantial compliance with the Bethesda CBD Sector Plan, as Amended. Accordingly, the application will comply with the first element of the

DPA 06-1 Page 9.

Resolution No.: 16-98

purpose clause by allowing implementation of applicable Master Plan objectives. However, the small size of the intended development makes it virtually impossible for the builder to satisfy each element of the purpose clause unless one evaluates this development as part of the larger neighborhood.

Typically, developments in the PD Zone are, as mentioned in the "purpose clause," large in scale, a characteristic which enables the developer to employ the kinds of pedestrian circulation networks, open spaces and recreational areas which are goals of the Zone. The small size of this project limits the use of extensive common areas and pedestrian circulation networks. Nevertheless, Zoning Code §59-C-7.122 does recognize that a PD Zone may be applied to small developments, and this project's location near the heart of Bethesda allows it to achieve the PD Zone's social interaction goals in the context of the surrounding area. The development will be close enough for people to walk to nearby restaurants, shops and entertainment.

Moreover, the new development plan calls for a much larger project than originally planned (*i.e.* the original plan called for 10 townhouses, while the plan amendment would allow a 46 unit building to be added to the site). The additional size allows Applicants to supply additional amenities, such as a restaurant and roof-top common areas. Thus, the present application is more in keeping with the purposes of the PD-75 Zone than the original proposal approved by the Council in LMA G-808. More importantly, it will provide a diversity of housing types, called for in the "purpose" clause, but not provided under the G-808 townhouse plan.

Visually, the planned structure will be an improvement over the present office building and gravel parking lot. As noted by the Technical Staff, the new building will front on both Woodmont Avenue and Battery Lane to activate the streetscape. The architecture was designed to blend well with the existing single-family home on the site, and it will provide an interesting gateway to Woodmont Triangle from the north.

DPA 06-1 Page 10.

Resolution No.: <u>16-98</u>

In addition, the proposed development would provide the "maximum of safety, convenience and amenity" for both the residents and their neighbors, another stated purpose of the PD Zone. The eight-story structure will have safe vehicular access via the recessed drop-off area on Woodmont Avenue and the existing single driveway on Battery Lane. Parking will be in a two-level underground garage, except for the service court parking and the existing two-car garage attached to the Lipnick residence. The uncontradicted record in this case establishes that vehicular and pedestrian access and circulation will be safe and efficient. Moreover, living within easy walking distance of a Metro station and having the numerous Bethesda retail establishments as well as the Battery Lane Local Park in the neighborhood will be great conveniences. Residents and the public will also benefit from the 30% green area proposed for this project, although the roof-top green space will not be available to the general public.

The goal of visual compatibility will be achieved by designing the proposed building to mesh architecturally with the existing detached, single-family home, and by the similarity of the proposed eightstory building to other structures existing and planned in the surrounding area. In fact, the new development plan calls for a structure that is more in keeping with its surrounding area than the townhouse proposal approved in G-808. Land use compatibility is provided by the fact that the proposed residential use fits in well both with the nearby residential uses and with the variety of local amenities available in Bethesda within walking distance. It is also consistent with the Land Use Plan provided on page 27 of the 2006 Woodmont Triangle Amendment.

Technical Staff correctly observes that "the building height provided will be compatible with adjacent development and will integrate mutually compatible uses," because "[t]he proposed height is higher than adjacent mid-rise residential development to the west, but it is lower than adjacent residential development at 8400 Wisconsin Avenue, which is 100 feet." Also, "[t]he residential use is consistent with existing and planned land use in the surrounding area ... [and t]he commercial use ... [will] fit into the fabric of the urban environment of the Bethesda CBD." Exhibit 25, p.6. It should also be noted that the

DPA 06-1 Page 11.

Resolution No.: 16-98

Amended Sector Plan allows heights up to 110 feet directly across Battery Lane to the south (Diagram on Page 12 of the Sector Plan Amendment); and the property to the north is NIH, an institutional use with large buildings.

The proposed use of the subject site as a mixed-use, multi-family dwelling is also consistent with the planned use across Woodmont Avenue and with the other existing uses on Battery Lane, almost all of which are multi-family structures. Finally, the proposed building is compatible with the more urban style of development that is planned for the Woodmont Triangle area under the Sector Plan Amendment. The District Council finds that the new proposal for a mixed-use, eight-story condominium, would be more compatible with the surrounding area than the initial plan of ten townhouses for the subject site.

In sum, the proposed development is consistent with the intent and purposes of the PD-75 Zone. We next look to the "standards and regulations" of the PD-75 Zone, which are spelled out in Zoning Ordinance §§59-C-7.12 through 7.18.

Code Sections 59-C-7.121 and 59-C-7.122 are inapplicable because this application does not seek a reclassification of the zone, but only a development plan amendment.

Pursuant to Code §59-C-7.131, all types of residential uses are permitted in the PD-75 Zone except detached, single-family homes. The existing detached, single-family house on the site is permitted to remain because it predated the rezoning, approved by the Council in G-808. The Council determined at that time that it is a nonconforming use subject to the restrictions contained in Division 59-G-4 of the Zoning Ordinance.

Code Section 59-C-7.132(b) permits commercial uses in the PD-75 Zone under specified circumstances. Applicants seek to include a small amount of restaurant commercial space (3200 square feet of gross floor area) on the first floor of their proposed eight-story building. The District Council finds that such commercial space is permitted under Section 59-C-7.132(b) because the *Bethesda CBD Sector*

DPA 06-1 Page 12.

Resolution No.: <u>16-98</u>

Plan endorses such uses for the area. This application also satisfies the alternative prong of this section because a restaurant use would achieve the purpose of the zone by adding an additional and compatible amenity.

Section 59-C-7.14 determines the appropriate density category for the zone when reclassification is sought. That is not the case here, so this section is inapplicable.

Code Section 59-C-7.15, addresses compatibility, a subject which has already been discussed in the context of the Zone's purpose clause. Based on the preponderance of the evidence, the District Council concludes that the development proposed on the subject property would be compatible with and would not adversely affect the character of adjacent development.

Section 59-C-7.16 requires 30% green area for the PD-75 Zone. Textual Binding Element #4 of the Amended Development Plan calls for a minimum of 30% green area, thus meeting the 30% green-area requirement under the PD-75 density category.

Section 59-C-7.17, discusses dedication of land for public use. Applicants previously dedicated of 596 square feet of right-of-way along Battery Lane. No additional dedication is planned.

Section 59-C-7.18 specifies that off-street parking must be provided in accordance with the requirements of Article 59-E of the Zoning Ordinance. In this case, eighty-eight (88) parking spaces are required for the site, including both the residential requirements (54 spaces)² and commercial requirements (34 spaces). Applicants will provide the required 88 spaces on site in a two-level underground garage (75 spaces); in the service court (11 spaces); and in the exiting garage attached to the Lipnick single-family home (2 spaces).

² The number of residential parking spaces required in this case is reduced by 17% (from 65 to 54) pursuant to Zoning Ordinance §59-E-3.33(b)(3) because Applicants will be providing 17% of their dwelling units as MPDUs.

DPA 06-1 Page 13.

Resolution No.: 16-98

In sum, the District Council finds that Applicants have complied with all of the purposes, standards and regulations of the PD-75 Zone, as set forth in Article 59-C of the Zoning Ordinance.

The next finding required by Section 59-D-1.61 is a determination that the proposed development would provide the "maximum safety, convenience, and amenity of the residents." Since this required finding is practically identical with one of the purpose clause requirements for the PD-75 Zone, it has been discussed in that context, above. As noted there, Applicants have provided the maximum in safety, convenience and amenities for the future residents of this development.

§59-D-1.61(c): safe, adequate and efficient internal vehicular and pedestrian circulation systems.

The development plan provides an improved pedestrian circulation network with wider sidewalks and better access for residents and the public traveling through the area. As noted previously, the project is designed to provide safe, adequate, and efficient access for vehicles and pedestrians. Vehicular points of access will be provided on both Woodmont Avenue and Battery Lane. The Applicants have negotiated a common driveway agreement with the owner of the adjacent multi-family development to accommodate a shared driveway. The overwhelming evidence is that the site will provide safe, adequate and efficient pedestrian and vehicular access. Accordingly, the District Council finds that the proposed circulation systems and site access would be safe, adequate and efficient.

<u>§59-D-1.61(d): preservation of natural features</u>

There are no forests, specimen trees or natural features existing on the site. The site, which is mostly impervious at present, was significantly graded to construct the existing office building and parking lot. Applicants submitted a Natural Resources Inventory and Forest Stand Delineation (NRI/FSD), and received an exemption from the M-NCPPC as to forest conservation requirements in connection with LMA G-808. That exemption is still in effect. A Preliminary Storm Water Management Concept and Sediment Control Plan was also approved by the Department of Permitting Services in conjunction with LMA G-808;

Resolution No.: 16-98

however, Technical Staff determined that an amended plan must be filed prior to site plan review in the current case. Applicants agreed to add a textual binding element stipulating that a revised stormwater management concept plan will be submitted and must be approved prior to site plan. It is now Textual Binding Element #9.

In sum, the District Council finds that Applicants have demonstrated the environmental controls required by "Finding (d)."

§59-D-1.61(e): common area maintenance.

The property is owned by Co-Applicant, Laurence Lipnick, as demonstrated by the deed to the property filed as Exhibit 75. According to Applicants' counsel, Applicants will form a condominium association, which will be responsible for maintenance of common and quasi-public areas. He submitted a sample "Declaration of Condominium" of the kind which will be used for this development (Exhibit 76). It includes a provision (Article 2, Section 2.1(b)) for maintenance of common elements by the "Council of Unit Owners."

The District Council finds that Applicants have sufficiently demonstrated both ownership of the property and their commitment to perpetual maintenance of all recreational and other common or quasipublic areas.

<u>The Public Interest</u>

The final finding which is required under Maryland law is that the proposed Development Plan Amendment will be in the public interest. The proposed development will promote the "health, safety, morals, comfort, and welfare of the inhabitants of the regional district" (*i.e.*, the public interest) by providing the kind of residential development called for in the *1994 Bethesda CBD Sector Plan*, and the affordable housing which is a goal of the 2006 Woodmont Triangle Amendment, without any adverse effect on public facilities. It will offer an attractive transition from the north into the denser portions of DPA 06-1 Page 15.

Resolution No.: 16-98

Bethesda and will bring more residents within walking distance of Metro and a variety of convenience retail establishments in Bethesda. In sum, the District Council finds that the proposed Development Plan Amendment is in the public interest.

Based on the foregoing analysis and the Hearing Examiner's report, which is incorporated herein, and after a thorough review of the entire record, the District Council concludes that the proposed development satisfies the intent, purpose and standards of the PD-75 Zone; that it meets the requirements set forth in Section 59-D-1.61 of the Zoning Ordinance; that the application proposes a project that would be compatible with development in the surrounding area; and that the requested development plan amendment has been shown to be in the public interest. The District Council also finds that the legal issues raised by the People's Counsel and MCCF were appropriately decided by the Hearing Examiner, as detailed in his report. For these reasons and because approval of the instant application for a development plan amendment will aid in the accomplishment of a coordinated, comprehensive, adjusted, and systematic development of the Maryland-Washington Regional District, the application will be approved in the manner set forth below.

ACTION

The County Council for Montgomery County, Maryland, sitting as the District Council for that portion of the Maryland-Washington Regional District located in Montgomery County, approves the following resolution.

Development Plan Amendment (DPA) 06-1, requesting amendment of the Development Plan approved by the Council on March 30, 2004, in Local Map Amendment (LMA) # G-808, regarding the property located on part of Lot 48, Block 2, Northwest Park Subdivision, Plat No. 134, in the Seventh Election District, at 4811 Battery Lane, in the northwest quadrant of Woodmont Avenue and Battery Lane, in Bethesda, is <u>approved</u> subject to the specifications and requirements of the Development Plan DPA 06-1 Page 16.

Resolution No.: <u>16-98</u>

Amendment, Exhibit 78(b), provided that the Applicants submit to the Hearing Examiner, for certification, a reproducible original and three copies of the approved Development Plan Amendment within 10 days of approval, as required under Code §59-D-1.64.

This is a correct copy of Council action.

Linda M. Lauer, Clerk of the Council



Approved as to

Mull

MONTGOMERY COUNTY PLANNING BOARD THE MARYLAND-NATIONAL CAPITAL PARK AND PLANNING COMMISSION

Attachment 2

MCPB No. 09-91 Site Plan No. 820090010 Project Name: Woodmont View Date of Hearing: July 23, 2009

MONTGOMERY COUNTY PLANNING BOARD

RESOLUTION

WHEREAS, pursuant to Montgomery County Code Division 59-D-3, the Montgomery County Planning Board ("Planning Board") is vested with the authority to review site plan applications; and

WHEREAS, on November 20, 2008, Battery Lane, LLC ("Applicant"), filed an application for approval of a site plan for a multi-story building with 46 residential units and a restaurant, and an existing single family home to remain ("Site Plan" or "Plan") on 0.52 acres of PD-75-zoned land, located at the northwestern guadrant of intersection of Woodmont Avenue and Battery Lane ("Property" or "Subject Property"); and

WHEREAS, Applicant's site plan application was designated Site Plan No. 820090010, Woodmont View (the "Application"); and

WHEREAS, Planning Board staff ("Staff") issued a memorandum to the Planning Board, dated July 9, 2009, setting forth its analysis of, and recommendation for approval of the Application subject to certain conditions ("Staff Report"); and

WHEREAS, following review and analysis of the Application by Staff and the staff of other governmental agencies, on July 23, 2009, the Planning Board held a public hearing on the Application (the "Hearing"); and

WHEREAS, at the Hearing, the Planning Board heard testimony and received evidence submitted for the record on the Application; and

WHEREAS, on July 23, 2009, the Planning Board approved the Application subject to conditions on the motion of Commissioner Presley; seconded by Commissioner Alfandre; with a vote of 4-0, Commissioners Alfandre, Cryor, Hanson, and Presley voting in favor and one Planning Board position being vacant.

Legal Sufficiency: 8787 Georgia Avenus CRRCS begg Departmeno 10 Chairman's Office: 301.495.4605 Fax: 301.495.1320 www.MCParkandPlanning.org E-Mail: mcp-chairman@mncppc.org

NOW, THEREFORE, BE IT RESOLVED that, pursuant to the relevant provisions of Montgomery County Code Chapter 59, the Montgomery County Planning Board APPROVES Site Plan No. 820090010 for a multi-story building with 46 residential units and a 3200-square-foot restaurant, and an existing single family home to remain, on 0.52 gross acres in the PD-75 zone, subject to the following conditions:

Conformance with Previous Approvals

- 1. <u>Development Plan Conformance</u> The development must comply with the binding elements of the Development Plan Amendment 06-1.
- 2. <u>Special Exception Conformance</u> The development must comply with the conditions of approval of Special Exception S-2740 dated March 27, 2009.
- 3. Site Plan

Approval of this plan replaces Site Plan No. 820020260.

Environment

4. Stormwater Management

The development is subject to Stormwater Management Concept approval conditions dated January 15, 2002, and later reconfirmed on August 18, 2008, unless amended and approved by the Montgomery County Department of Permitting Services.

Architecture

- 5. The building height shall be limited to a maximum of 79 feet 4 inches as approved by DPA 06-1, but may be approved for a maximum of 90 feet if the DPA is amended to permit the increased height prior to Certified Site Plan without the requirement to come back to the Planning Board for further review.
- 6. The final design of the building façade will substantially conform to the architectural renderings received by MNCPPC on May 20, 2009, including fenestration and the provision of terraces/balconies.

Parks, Open Space, & Recreation

7. Common Open Space Covenant

> Record plat of subdivision shall reference the Common Open Space Covenant recorded at Liber 28045 Folio 578 ("Covenant"). Applicant shall provide verification to M-NCPPC staff prior to issuance of the use and occupancy permit that Applicant's recorded Homeowners Association Documents incorporate by reference the Covenant.

8. <u>Recreation Facilities</u>

The Applicant must provide sitting areas, an indoor community room, an exercise room and a swimming pool.

Adequate Public Facilities (APF)

- 9. Adequate Public Facilities (APF)
 - a) An APF finding for school capacity must be made by the Planning Board prior to building permit release unless the school moratorium is no longer in effect.
 - b) The APF review, exclusive of the schools test, for this development will remain valid for 85 months from the date of mailing of the Planning Board Resolution for the Site Plan.

10. Transportation

The Applicant shall comply with the condition of approval from M-NCPPC-Transportation Planning in the memorandum dated June 18, 2009.

Density & Housing

11. Moderately Priced Dwelling Units (MPDUs)

- a) The development must provide 17 percent MPDUs on-site in accordance with the letter from the Department of Housing and Community Affairs dated April 27, 2009.
- b) The Applicant is receiving a 22 percent density bonus for providing 17 percent (or eight) MPDUs on-site.
- c) The MPDU agreement to build shall be executed prior to the release of any building permits.

Site Plan

12. Lighting

- a) The lighting distribution and photometric plan with summary report and tabulations must conform to IESNA standards for residential development.
- b) All onsite light fixtures must be full cut-off fixtures, except for the wallmounted fixtures.

- c) Deflectors shall be installed on all fixtures causing potential glare or excess illumination, specifically on the perimeter fixtures abutting the adjacent residential properties.
- d) Illumination levels shall not exceed 0.5 footcandles (fc) at any property line abutting county roads and residential properties.
- e) The height of the light poles shall not exceed 13 feet including the mounting base.

13. Development Program

The Applicant must construct the development in accordance with a development program that will be reviewed and approved prior to the approval of the Certified Site Plan. The development program must include the following items in its phasing schedule:

- a) Street lamps and sidewalks must be installed within six months after street construction is completed. Street tree planting may wait until the next growing season.
- b) On-site amenities including, but not limited to, sidewalks, benches, trash receptacles, and bicycle facilities must be installed prior to release of any residential building occupancy permit.
- c) Clearing and grading must correspond to the construction phasing to minimize soil erosion and must not occur prior to approval of the Sediment Control Plan, and M-NCPPC inspection and approval of all tree-save areas and protection devices.
- d) The development program must provide phasing for installation of on-site landscaping and lighting.
- e) The development program must provide phasing of dedications, stormwater management, sediment and erosion control, trip mitigation, and other features.

14. Certified Site Plan

Prior to approval of the Certified Site Plan the following revisions must be made and/or information provided subject to Staff review and approval:

- a) Include the stormwater management concept approval, development program, inspection schedule, and site plan resolution on the approval or cover sheet.
- b) Add a note to the site plan stating that an APF finding regarding school capacity must be made before a building permit may be issued unless the school moratorium is no longer in effect.
- c) Add a note to the site plan stating that "M-NCPPC staff must inspect all tree-save areas and protection devices prior to clearing and grading".
- d) Modify data table to reflect changes to the building height, and parking as a result of bedroom-unit mix and development standards enumerated in

the staff report, unless the increased height is approved by an amendment to DPA 06-1.

- e) Ensure consistency off all details and layout between site plan and landscape plan.
- f) Provide for an alternate plant list on the landscape plan.

BE IT FURTHER RESOLVED that all site development elements as shown on Woodmont View drawings stamped by the M-NCPPC on May 20, 2009, shall be required, except as modified by the above conditions of approval; and

BE IT FURTHER RESOLVED that, having given full consideration to the recommendations and findings of its Staff, the Planning Board hereby expressly adopts and incorporates by reference the Staff Report (except as modified herein), and upon consideration of the entire record, the Montgomery County Planning Board FINDS, with the conditions of approval, that:

1. The Site Plan conforms to all non-illustrative elements of a development plan or diagrammatic plan, and all binding elements of a schematic development plan, certified by the Hearing Examiner under Section 59-D-1.64, or is consistent with an approved project plan for the optional method of development if required, unless the Planning Board expressly modifies any element of the project plan.

As conditioned, the site plan conforms to all non-illustrative elements and binding elements of the Development Plan Amendment (DPA 06-1) approved by the County Council on April 24, 2007, with the Resolution No. 16-98, specifically with regard to the height of the building. The binding elements quantified certain development standards, such as the number of dwelling units, building height, setbacks, green space, building coverage, and residential parking spaces because the zone does not have any requirements for some of these.

2. The Site Plan meets all of the requirements of the PD-75 zone and where applicable conforms to an urban renewal plan approved under Chapter 56.

The uses approved are allowed in the PD-75 Zone and the site plan fulfills the purposes of the zone by integrating mutually compatible uses, such as residential and restaurant, which encourages social and community interaction and activity among those who live and work within the area.

The Staff Report contains a data table that lists the zoning ordinance required development standards and the developments standards proposed for approval. The Board finds, based on the aforementioned data table, and other uncontested evidence and testimony of record, that the Application meets all of the applicable

requirements of the PD-75 Zone. The following data table sets forth the development standards approved by the Planning Board and binding on the Applicant.

Data Table

| Development Standards Approved by the Planning Board and Binding on the Applicant | | |
|---|--|--|
| 0.52 acres (22,618 sq. ft.) | | |
| 0.14 | | |
| 91.5 | | |
| (75 du/ac X 1.22 MPDU bonus) | | |
| 17% | | |
| 47 1 ^(a) 38 8 | | |
| | | |
| 0 | | |
| 0 | | |
| 11.5 | | |
| 40.5 | | |
| 79'-4" ^(b) | | |
| 60.5 | | |
| (0.31 acres) | | |
| 40.5 (9,158 sq. ft.) | | |
| 16.6 (3,753 sq. ft.) | | |
| 23.9 (5,405 sq. ft.) | | |
| 101 | | |
| | | |
| | | |
| | | |
| | | |
| | | |
| | | |
| | | |
| | | |

| sp/1000 GLS | |
|---|---|
| Motorcycle spaces | 2 |
| Bicycle spaces (@ 1 sp/ 20 parking spaces) | 7 |
| On-site loading | 1 |

(a) Existing one-family detached house to remain with approved special exception S-2740 as a charitable/philanthropic use.

- (b) Although the Zoning Ordinance does not specify a maximum building height for the PD-75 Zone, the Sector Plan Amendment specifies 65 feet, which also recognizes that additional height may be permitted when MPDUs are provided onsite. Binding element no. 2 of DPA 06-1 specifies a building height of 79 feet 4 inches measured from the adjoining curb grade along Woodmont Avenue to the highest point of the main roof slab (the roof area covering the major area of the building excluding mechanical, access, elevator penthouses, and decorative gables) with final height measurement subject to review and adjustment by the Planning Board at site plan approval. The Planning Board found that if DPA 06-1 was amended to allow a greater height up to 90 feet, the increased height was acceptable.
- 3. The locations of the buildings and structures, the open spaces, landscaping, recreation facilities, and pedestrian and vehicular circulation systems are adequate, safe, and efficient.

a. Buildings and Structures

The approved multi-use building includes 46 dwelling units (including 8 MPDUs) and a "Quality Restaurant" as required by binding element number 10 of the DPA 06-1. The building extends from the existing single-family home which will remain at the northern property line to the southern property line at the intersection of Woodmont Avenue and Battery Lane. There is an approximate 15-foot wide landscaped area between the two buildings. The new building will have a covered vehicular drop-off area on the Woodmont Avenue side to facilitate access to the restaurant at the ground floor. The restaurant's access is from both Woodmont Avenue and Battery Lane. The outdoor eating area on Battery Lane, along with the streetscape improvements, will help to activate this intersection. The residential units will be accessed from the drop-off area, which connects to an interior lobby area. The building's location and orientation are adequate, safe and efficient, while meeting the aesthetic concerns of the area and the character envisioned by the Master Plan.

b. <u>Open Spaces</u>

This zone does not have an open space requirement; instead it has a minimum green area requirement of 30 percent of the gross tract area, which was confirmed by binding element number 4 of the DPA 06-1. The plan meets the green area requirements by providing a combined total of 40.5 percent of green space, of which 16.6 percent is located at street level and 23.9 percent on the

> rooftop of the building. All green areas (including the active/passive recreation rooftop green area) for the building will be accessible to all residents of the condominium, as required by binding element number 5 of the DPA 06-1. Although green area requirements are typically met on the ground as opposed to building rooftops, the green area definition does not preclude the proposed location of green area within the building footprint. The general location of this site, in the Bethesda Central Business District, implies that certain urban densities will promote creative and unconventional approaches to fulfilling the green area requirements. In addition, there is at least one precedent in Bethesda, the LMA G-864 for the Christ Evangelical Lutheran Church of Bethesda Chevy Chase, where rooftop green area has been counted towards the green area requirement. In this case, the Hearing Examiner concluded that "the fundamental intent of the definition and the green area requirement was to provide useful outdoor recreation space for apartment dwellers, and that goal can be satisfied with a well-designed rooftop recreation area as well as on the ground" (p.145). The open space adequately and efficiently addresses the needs of the use and the recommendations of the Master Plan, while providing a safe and comfortable environment.

c. Landscaping and Lighting

The landscaping consists of street trees along Woodmont Ave and Battery Lane to match the species and general spacing of the existing street trees, and raised planters with shrubs on the Battery Lane and Woodmont Avenue façades of the building. Additional landscaping is located along the edges of the roof and on the pool deck, and consists of shrubs and flowering trees, which add interest and provide enclosure for these areas. The landscape provided is safe, adequate and efficient and it meets the standards of the 1992 Bethesda Streetscape Plan.

The lighting plan consists of street lights that meet the standards of the 1992 Bethesda Streetscape Plan and wall mounted lights around the perimeter of the building that provide adequate and efficient levels of illumination to have a safe pedestrian environment.

d. <u>Recreation Facilities</u>

The recreation facilities provided include various sitting areas, an indoor community room, an indoor exercise room, and a swimming pool. These facilities meet the M-NCPPC Recreation Guidelines for a multi-family high-rise development of 5 stories or more, and a single-family detached house in a lot of 20,000 square feet or more. The facilities provided are adequate, safe and efficient at serving the recreational needs of the residents.

e. Vehicular and Pedestrian Circulation

Pedestrian access from adjacent sidewalks adequately and efficiently integrates this site into the surrounding area. Pedestrian access will be improved through a widening of the existing sidewalk near the northern property line to include the entire width between the curb and the existing fence of the existing house. Pedestrian circulation along Woodmont Avenue is interrupted by the access to the vehicular drop-off area, however, this is mitigated via flush pavement between the sidewalk and the drop-off area (no curb), and the slope is maintained at a maximum of 2 percent at the crossing points. The standards of the Bethesda Streetscape Plan help to improve pedestrian access throughout the CBD by assuring that adequate sidewalks and connections are provided.

In addition to the one-way vehicular drop-off/pick-up loop at Woodmont Avenue, vehicular circulation takes place in the rear of the building through a two-way driveway located within a 20-foot wide shared access easement between the subject site and the adjoining property to the west. This driveway, connecting to Battery Lane and running parallel to Woodmont Avenue, provides access to the 3-level parking garage underneath the building. Three separate entrances to the parking garage provide access to the service court level, parking level 1, and parking levels 2 and 3, respectively. Both residential and restaurant parking needs will be accommodated within the 3 levels of parking. The existing single-family detached house (Children's Inn) has separate parking underneath the house.

The Applicant must provide an easement for future dedication of up to 5 more feet of right-of-way for a total of 40 feet from the centerline of Woodmont Avenue near the northern property line to conform with the Bethesda CBD Sector Plan. When dedicated, the existing fence in front of the existing house (Children's Inn) would be located within the additional public right-of-way. At that time, the Applicant must obtain a revocable easement agreement from Montgomery County that includes liability and maintenance considerations for the fence.

The design of the pedestrian and vehicular circulation systems allows for adequate and efficient access to the site and the building, while creating a safe atmosphere for pedestrians, cyclists, and vehicles.

4. Each structure and use is compatible with other uses and other site plans and with existing and proposed adjacent development.

The uses approved are compatible with the adjacent and confronting uses as well as the approved adjacent development. The approved residential use will increase the supply of existing multi-family housing in the Battery Lane District,

> whereas the restaurant at street level will help to activate the intersection of Woodmont Avenue and Battery Lane. The proposal also conforms with the highrise or garden apartment land use designation for this area of the Battery Lane District by the *March 2006 Woodmont Triangle Amendment to the Bethesda CBD Sector Plan.*

> Although the proposed building height of 90 feet would be compatible with the surrounding buildings, the Planning Board is not in support of the additional story (approximately 10 feet 8 inches) because the proposal is not in conformance with DPA 06-1. The DPA has already granted a 22 percent height bonus above the Sector Plan recommended height limit of 65 feet due to the provision of over 15 percent MPDUs onsite. Therefore, the Planning Board recommends that the proposed building height be limited to 79 feet 4 inches as approved by DPA 06-1.

The Applicant argued that the building height at 90 feet would allow for a better building overall, which would still be compatible with the surrounding buildings. Specifically, the increased building height would allow for all MPDUs to be 2-bedroom, as opposed to a mix of one and two-bedroom MPDUs as approved by the DPA 06-1, and better amenities for the residents of the building. The additional height with the site plan proposal accommodated the community and exercise rooms, two dwelling units, and an outdoor pool with seating areas.

The Planning Board concluded that Binding Element No. 2 of DPA 06-1 left flexibility for the Planning Board to make the final determination of the building height at site plan approval. However, this binding element should be read in the context of the entire case, which makes it clear that it referred to minor adjustments to the building height as reflective of the final determination of the building measuring point. It is unreasonable to believe that this language meant to accommodate an additional story, or a 10 feet 8 inch increase in the building height, at the sole discretion of the Planning Board and without further review or analysis by the Hearing Examiner.

As amended, the building height at 79 feet 4 inches will be compatible with the nearby buildings and is located such that it will not adversely impact existing or proposed adjacent uses. This building height is higher than the adjacent mid-rise residential building to the west, and lower than the approved building located directly across Woodmont Avenue at 8400 Wisconsin Avenue, at approximately 90 feet. An 8-story building along with the approved building at 8400 Wisconsin Avenue will continue to frame the northern entrance to Bethesda along Woodmont Avenue to create a gateway as recommended by the *July 1994 Bethesda CBD Sector Plan.* In addition, the amended height will provide a better transition between the 200-foot buildings of the Bethesda Metro Station and the edges of the Central Business District. The Applicant has already demonstrated

> the total number of units can be accommodated within the lower height through the DPA, but will most likely result in a different bedroom mix.

> The PD-75 Zone contains no standards for building setbacks and the DPA 06-1 approved minimum setbacks as part of binding element no. 3. The building will be at the property line on Woodmont Avenue and Battery Lane with zero foot setbacks, which is consistent with the urban character envisioned for the Woodmont Triangle and the PD-75 zoning of this narrow site. The sidewalks surrounding the site will be upgraded according to the Bethesda Streetscape Plan.

The approved building is compatible with the existing one-family dwelling through architectural treatments and materials used. The building has varying roof lines and step-backs for upper floors, which help increase compatibility with the height of the existing house. The north elevation of the building incorporates balconies that face the existing house and the 15-foot landscaped area between the building and the existing house.

5. The Site Plan meets all applicable requirements of Chapter 22A regarding forest conservation, Chapter 19 regarding water resource protection, and any other applicable law.

The site is exempt from the Montgomery County Forest Conservation law. There is no forest on-site. Exemption 42002206E was approved in January 2002. Therefore, no forest conservation or tree save plan review by the Planning Board is required.

The stormwater management concept consists of on-site water quality control via installation of a hydrodynamic structure and a waiver request for water quantity control.

BE IT FURTHER RESOLVED, that this resolution constitutes the written opinion of the Board and incorporates by reference all evidence of record, including maps, drawings, memoranda, correspondence, and other information; and

BE IT FURTHER RESOLVED, that this Site Plan shall remain valid as provided in Montgomery County Code § 59-D-3.8; and

BE IT FURTHER RESOLVED, that the date of this resolution is <u>SEP 1 4 2009</u> (which is the date that this resolution is mailed to all parties of record); and

BE IT FURTHER RESOLVED, that any party authorized by law to take an administrative appeal must initiate such an appeal within thirty days of the date of this Resolution, consistent with the procedural rules for the judicial review of administrative agency decisions in Circuit Court (Rule 7-203, Maryland Rules).

CERTIFICATION

This is to certify that the foregoing is a true and correct copy of a resolution adopted by the Montgomery County Planning Board of The Maryland-National Capital Park and Planning Commission on motion of Commissioner Wells-Harley, seconded by Commissioner Presley, with Commissioners Hanson, Alfandre, Presley, and Wells-Harley voting in favor of the motion, and with Commissioner Cryor absent, at its regular meeting held on Thursday, September 10, 2009, in Silver Spring, Maryland.

Royce Hanson, Chairman Montgomery County Planning Board

8-09001 – Woodmont View

Alvin I. Brown et al 7900 Wisconsin Avenue, Suite 403 Bethesda, MD 20814

Montgomery County EOB 101 Monroe Street Rockville, MD 20850

Crimson 8400 Bethesda, LLC 1980 Post Oak Blvd. Suite 1600 Houston, TX 77056

Bradley Hill Elementary 8701 Hartsdale Avenue Bethesda, MD 20814

North Bethesda Middle School 8935 Bradmoor Drive Bethesda, MD 20814

Wyngate Elementary School 9300 Wadsworth Drive Bethesda, MD 20814

Kos N. & A. G. Johns 4848 Battery Lane #100 Bethesda, MD 20814

Edgewood/Glenwood Citizens Association Steve Sawicki, President 8213 Maple Ridge Road Bethesda, MD 20814

Battery Park Citizens Association Diana Bruhn 7220 Genbrook Road Bethesda, MD 20814 Battery Lane LLC c/o Laurence H. Lipnick 8324 Woodmont Avenue Bethesda, MD 20814

Investors Battery Lane LLC c/o Kossow Mgmt. Corp. 1130 Taft Street Rockville, MD 20850

United States of America C Street, 18th & 19th Streets, NW Washington, Dc 20006

Bethesda Elementary School 7600 Arlington Road Bethesda, MD 20814

North Chevy Chase Elementary School 3700 Jones Bridge Road Chevy Chase, MD 20814

Chevy Chase Elementary 4015 Rosemary Street Chevy Chase, MD 20815

7400 Arlington Road Bethesda, MD 20814

Edward R. Turner 4848 Battery Lane Bethesda, MD 20814

Battery Park Citizens Association Malcolm Rivkin, Zoning Chair 7801 Fairfax Road Bethesda, MD 20814

Battery Park Citizens Association Alfred Levitt, Legal Counsel 8035 Park Lane Bethesda, MD 20814 Laurence H. Lipnick 8324 Woodmont Avenue Bethesda, MD 20814

8227 Woodmont LP 4919 Bethesda Avenue #200 Bethesda, MD 20814

Icabod LLC 8420 Wisconsin Avenue Bethesda, MD 20814

Bethesda Chevy Chase High 4301 East West Highway Bethesda, MD 20814

Walt Whitman Highway 7100 Whittier Boulevard Bethesda, MD 20814

Thomas W. Pyle Middle School 6311 Wilson Lane Bethesda, MD 20814

Charles f. & H. M. Bahn 118 Hesketh Street Chevy Chase, MD 20815

Vaghi Family LLC 4225 Dresden Street Kensington, MD 20895

Battery Park Citizens Association Steven Teitelbaum 7813 Exeter B Bethesda, MD 20814

Battery Lane Tenants Association John Murgolo c/o Alden Management 7900 Wisconsin Avenue #403 Bethesda, MD 20814 Spanish Speaking People of Bethesda Pedro Porro 5729 Bradley Boulevard Bethesda, MD 20814

Camelot Mews HOA Barbara Barracato Bethesda Management Company 7979 Old Georgetown Road #670 Bethesda, MD 20814

Whitehall Condo. Association Michael Tardiff, President 8315 North Brook Lane, Suite 1202 Bethesda, MD 20814

Riviera of Chevy Chase Condo. President/Board of Directors 4242 East West Highway #715 Chevy Chase, MD 20815

Kenwood Forest Condo. II Property Manager 6658 A Hillandale Road Chevy Chase, MD 20815

City Homes of Edgemoor HOA Mary Fisher Allied Realty Property Management 7605 Arlington Road #100 Bethesda, MD 20814

Edgemoor Citizens Association Len Simon, President P.O. Box 30459 Bethesda, MD 20814

East Edgemoor Property Owners Lawrence Funt, President 4905 Edgemoor Lane Bethesda, MD 20814

Bethesda Parkview Citizens Association Jon Alterman 4508 Traymore Street Bethesda, MD 20814

Whitehall Condo. Association Penelope Alberg 4977 Battery Lane #804 Bethesda, MD 20814 Bethesda Coalition Dennis Wood 4109 Woodbine Street Chevy Chase, MD 20815

City Commons of Bethesda Property Manager Allied Realty 7605 Arlington Road, Suite 100 Bethesda, MD 20814

Whitehall Condo. Association Michael Modesitt Management Office 4977 Battery Lane Bethesda, MD 20814

Kenwood Forest Condo. II Wayne McCreedy Armstrong Management Services 3959 Pender Drive #205 Fairfax, VA 22030

English Village Association Marcia Sullivan, President 5715 Wilson Lane Bethesda, MD 20817

English Village Association Lynn Barclay, Contact 5719 Aberdeen Road Bethesda, MD 20814

Elm Street-Oakridge-Lynn Civic Assn. Roger Mitchell, President 4501 Elm Street Chevy Chase, MD 20815

Greenwich Forest Citizens Association Stephen Burks 8025 Hampden Lane Bethesda, MD 20814

Locust Hill Citizens Association Kristen Hohman, President 4802 Enfield Road Bethesda, MD 20814

Huntington Terrace Citizens Association Ann Dorough, President 8604 Grant Street Bethesda, MD 20817 Camelot Mews HOA Sue Polis, Board of Directors 8336 Northbrook Lane Bethesda, MD 20814

City Commons of Bethesda Spencer Brown, President 8923 Battery Place Bethesda, MD 20814

Riviera of Chevy Chase Condo. Mike Maloney CFM Management Services 5250 Cherokee Avenue, Suite 100 Alexandria, VA 22312

Camelot Mews HOA Property Manager Bethesda Management Company104: Motor City Drive, #402 Bethesda, MD 20817

City Homes of Edgemoor HOA Joseph Dr. Young, President 4846 Montgomery Lane Bethesda, MD 20814

Christopher Condominium Steven Wishnow, President 44808 Moorland Lane #1205 Bethesda, MD 20814

East Bethesda Citizens Association Andy O'Hare, President Box 41020 Bethesda, MD 20824

Chevy Chase Hills Civic Association John Steel, President 8416 Lynwood Place Chevy Chase, MD 20815

Maplewood Citizens Association Myers Allen, President 9319 Fresno Avenue Bethesda, MD 20814

Sonoma Citizens Association Joan Lunney, Secretary 8903 Grant Street Bethesda, MD 20817 Sacks Neighborhood Association Miriam Israel, President 4826 Leland Street Chevy Chase, MD 20815

South Bradley Hills Neighborhood Al Beer, President 5412 Burling Road Bethesda, MD 20814

Maplewood Citizens Association Sharon Constantine, Co-President 9406 Kingsley Avenue Bethesda, MD 20814

Citizens for a Better Montgomery George Sauer 8307 Post Oak Road Potomac, MD 20854

Kenwood Forest Condo. II Thomas Hutchison 6640 Hillandale Road Chevy Chase, MD 20815

Audubon Naturalist Society Delores Milmore, Contact 8940 Jones Mill Road Chevy Chase, MD 20814

Celebrate Rural Montgomery Andrea Arnold, Managing Director 4000 Albermarle Street, NW #310 Washington, DC 20016

Sonoma Citizens Association Barbara Fichman 5605 Sonoma Road Bethesda, MD 20817

Martin Klauber People's Counsel 100 Maryland Avenue – Room 226 Rockville, MD 20850

Gutschick, Little & Weber, P.A. Dave Weber 3909 National Drive Burtonsville, MD 20866 Town of Chevy Chase-Section IV Todd Hoffman, Town Manager 4301 Willow Lane Chevy Chase, MD 20815

Greater Bethesda-Chevy Chase Coalition Mier Wolf, President 7522 Lynn Street Chevy Chase, MD 20815

Edgemoor Citizens Association Shepard Sheinkman 5119 Wessling Lane Bethesda, MD 20814

Northern Montgomery County Alliance Julius Cinque, Chair 22300 Slidell Road Boyds, MD 20841

Marylanders for a Second Crossing Tom Reinheimer, Chairman 18303 Crestmount Road Boyds, MD 20841

Midatlantic Off Road Enthusiast (M.O.R.E.) Austin Steo, Contact 14142 Angelton Terrace Burtonsville, MD 20866

Washington Area Bicyclist Association WABA 1803 Connecticut Avenue NW 3rd Floor Washington, DC 20009

Sonoma Citizens Association Joy Rafey 8909 Mohawk Lane Bethesda, MD 20817

David O'Bryon City Homes of Edgemoor HOA 4906 Montgomery Lane Bethesda, MD 20814

Morris Architects Eric Morris 1726 Connecticut Avenue, Suite 300 Washington, DC 20009 Wilson Lane Safety Coalition George Nolfi, Chairman 4903 Edgemoor Lane #603 Bethesda, MD 20814

Barrett & Audobon Ad HOC John Wetmore, President 5305 Bradley Boulevard Bethesda, MD 20814

Sonoma Citizens Association Jordan Goldstein 8909 Oneida Lane Bethesda, MD 20817

Montgomery County Taxpayer League Marvin Weinman, President P.O. Box 826 Rockville, MD 20848

Sierra Club-Montgomery County Grou Jim Fary, Charir 2836 Blue Spruce Lane Silver Spring, MD 20906

Montgomery County Civic Federation Donna Savage, V.P. District 18 10804 McComas Court Kensington, MD 20895

Christopher Condo. Alvin Aubinoe Aubino Management 7507 Arlington Road Bethesda, MD 20814

Sacks Neighborhood Association Alicia Wattenberg 4814 Wellington Drive Chevy Chase, MD 20815

Debra S. Borden, Esq. Linowes & Blocher LLP 7200 Wisconsin Avenue, Suite 800 Bethesda, MD 20814

Linowes & Blocher, LLP Stephen Z. Kaufman 7200 Wisconsin Avenue, Suite 800 Bethesda, MD 20814 Kevin & Val Lubbers 5000 Battery Lane #504 Bethesda, MD 20814

Sara Brodie City Commons of Bethesda 7605 Arlington Road, Suite 100 Bethesda, MD 20814

Chairman Oakmont Citizens Committee P.O. Box 34595 Bethesda, MD 20827-0595

John Murgolo Battery Lane Tenants 7900 Wisconsin Avenue, Suite 403 Bethesda, MD 20814

Philip McMann Sonoma Citizens Association 8909 Grant Street Bethesda, MD 20817

Maureen Thomas Sonoma Citizens Association 8913 Oneida Lane Bethesda, MD 20817

David Podolsky Town of Chevy Chase 25 West Middle Lane Rockville, MD 20850

Bob Wisman Huntington Terrace Citizens Association 5522 McKinley Street Bethesda, MD 20817

Contact Washington Metro Area Transit Authority 600 Fifth Street, NW Washington, DC 20001 April Birnbaum 3 Bethesda Metro Center Suite 460 Bethesda, MD 20814

Len Simon Edgemoor Citizens Association P.O. Box 30459 Bethesda, MD 20824

Barbara Barracato Camelot Mews Homeowners Assn. 10411 Motor City Drive, Suite 402 Bethesda, MD 20817

Sara Brodie City Homes of Edgemoor HOA 7605 Arlington Road, Suite 100 Bethesda, MD 20814

Robert Smythe Sacks Neighborhood Association 4807 Wellington Drive Chevy Chase, MD 20815

Ginanne Italiano Bethesda-Chevy Chase CC 7910 Woodmont Avenue, #1204 Bethesda, MD 20814

Brent Polkes Concerned Families of City Homes 4808 Montgomery Lane Bethesda, MD 20814

Ronald McNabb TROT 12435 Meadowood Drive Silver Spring, MD 20904

John Luke Montgomery County Air Park 7940 Air Park Road Gaithersburg, MD 20879 Robert Brewer 3 Bethesda Metro Center Suite 460 Bethesda, MD 20814

Brenda Lizzio Elm Street-Oakridge-Lynn Civic Assn. 4218 Oakridge Lane Chevy Chase, MD 20815

Ilaya Hopkins East Bethesda Citizens Association O. O. Box 41020 Bethesda, MD 20824

Christine Parker Greenwich Forest Citizens Association 8020 Hampden Lane Bethesda, MD 20814

Sara Gilbertson Battery Park Citizens Association 5107 Battery Lane Bethesda, MD 20814

Ellen Rader Sacks Neighborhood Association 4841 Leland Street Chevy Chase, MD 20815

Amy Shiman Huntington Terrace Citizens Association 5517 Hoover Street Bethesda, MD 20817

Judith Christensen Montgomery Preservation, Inc. 6 Walker Avenue Gaithersburg, MD 20877

Jim Humphrey Montgomery County Civic Federation 5104 Elm Street Bethesda, MD 20814

| Resolution No.: | 16-1520 |
|-----------------|------------------|
| Introduced: | October 19, 2010 |
| Adopted: | October 19, 2010 |

COUNTY COUNCIL FOR MONTGOMERY COUNTY, MARYLAND SITTING AS A DISTRICT COUNCIL FOR THAT PORTION OF THE MARYLAND-WASHINGTON REGIONAL DISTRICT WITHIN MONTGOMERY COUNTY, MARYLAND

By: District Council

SUBJECT: Approval of Development Plan Amendment (DPA) 10-2; Battery Lane, G-808

OPINION

The application for Development Plan Amendment ("DPA") No. 10-2 was filed by Battery Lane, LLC on February 1, 2010. It seeks to amend the previously approved development plan for the Woodmont View project in Bethesda to add 10 feet 8 inches to the height of the approved residential building, for a maximum building height of 90 feet. The property consists of approximately 22,618 feet of land in the PD-75 zone, located at the northwest corner of Woodmont Avenue and Battery Lane, in Bethesda. It is currently improved with a single-family house, a 4-story office building, and associated asphalt paving for parking and driveway access.

Zoning Application G-808, approved on March 30, 2004, reclassified the site from the C-T zone to the PD-75 zone. The development proposal was for 10 townhouses designed to match the architectural appearance of the existing single-family house, built at the northern end of the property in phase one. The maximum building height, per the Woodmont Triangle Amendment to the Bethesda CBD Sector Plan, was 65 feet. There is no specific height limit in the PD zone; it is to be established at the time of site plan.

The development proposal approved in the 2004 rezoning, which called for the construction of 11 townhouses, was revised in April 2007 by DPA-06-1. The development plan, as amended, allowed development of the site with an eight story, 46-unit residential building, including 8 MPDUs, at a building height of 79 feet, 4 inches, and a commercial use on the ground floor of the residential building. The existing single-family house on the northern end of the site was to be retained, but the existing four-story office building on the southern extreme of the property would be demolished.

In November 2008, the applicant filed for approval of a site plan for the multi-story building with 46 dwelling units, the restaurant, and the single-family house. Under the site plan application, building height would be increased from 79 feet 4 inches to 90 feet. The site plan was approved by the Planning Board on July 23, 2009 with a condition limiting building height

to 79 feet 4 inches as approved by DPA-06-1, but the Board acknowledged that a building height of 90 feet did not create issues with respect to compatibility, because taller buildings in the immediate vicinity either already existed or had been approved. The Board made it clear that if DPA-06-1 was amended to allow the additional height, the site plan did not need to come back for further review.

The current development proposal would retain the existing single-family house, now occupied by the Children's Inn, and provide a multi-story, 46 unit residential building, with nine MPDUs, and a commercial use on the ground floor. The increased building height would permit the applicant to change the unit mix to an all two-bedroom building, provide higher ceilings for all units, and increase the amount of green space.

The applicant has an approved development plan and an approved site plan for construction of the residential building at 79 feet 4 inches. Development Plan Amendment 10-2 as proposed by the applicant does not involve a change in the area zoned, the proposed uses, or development density. However, Technical Staff of the Maryland-National Capital Park and Planning Commission recommended against approving the DPA because it felt that increasing the building height 10 feet 8 inches above the already increased 79 feet 4 inch height would be a substantial departure from the Sector Plan's recommended 65-foot height limit. *See* Technical Staff reported of July 1, 2010 (Exhibit 28). The Montgomery County Planning Board disagreed. *See* Planning Board letter of July 27, 2010 (Exhibit 30).

At its regular scheduled meeting on July 15, 2010, the Planning Board voted unanimously to recommend approval of DPA-10-2. The Planning Board found that the application is consistent with the purposes of the Planned Development (PD) zone and it satisfies all relevant standards of the PD-75 zone. The Board, in disagreeing with its staff, found the application to be in substantial compliance with the land use recommendations of the 2006 Woodmont Triangle Amendment to the Bethesda CBD Sector Plan and the 1994 Bethesda CBD Sector Plan. The Planning Board specifically considered whether it is appropriate and legally permissible to further increase the height of the development.

The Board expressed concern that, since the approved height already exceeds the master plan limit to accommodate the MPDUs, and the current application does not change the number of MPDU units, the proposal may not be in conformance with Section 59-D.1.61(a)(1). However, during the discussion, the applicant expressed an intention to increase the number of MPDU units by converting one of the market rate units into a two-bedroom MPDU unit, bringing the total number of MPDUs to 9 (19%). The Board considered the additional MPDU proffered by the applicant and found it to be a needed addition to the housing stock, particularly because it would be an affordable housing unit in the Battery Lane area of Bethesda.

The applicant also expressed an intention to make all units in the building two-bedroom dwellings, providing an unusually large number of two-bedroom MPDUs. This can only be achieved with the additional height requested. The Board found that providing a higher percentage of MPDU units (19%) as part of the proposed development and the need for additional height to accommodate the MPDUs in an all-two-bedroom building design ensured compliance with the Ordinance (Section 59-D-1.61(a)(1)). The Planning Board noted that

Section 59-D-1.61(a)(1) allows for the Master Plan height limit to be exceeded to the extent necessary to accommodate MPDU and bonus density units.

The Board suggested that the Binding Elements proffered by the applicant be amended to reflect the following elements:

- 1. The maximum number of dwelling units will be 47, including <u>19% MPDUs (or</u> <u>9 MPDUs)</u>.
- 2. The building height is proposed with a maximum height of 90 feet 0 inches measured from the pavement centerline along Woodmont Avenue to the highest point of the main roof slab (the roof area covering the major area of the building excluding mechanical, access, elevator penthouses, and decorative gables).
- 3. The minimum setbacks will be 0 feet for the front yards at Woodmont Avenue and Battery Lane, 11.5 feet for the side yard to the west, and 40.5 feet for the rear yard from existing building at the north property line.
- 4. The minimum green space will be 30% of gross tract area.
- 5. All green areas (including the active/passive recreation rooftop green area) for the condominium building will be accessible to the residents of the condominium building.
- 6. The maximum building coverage will be <u>60.5%</u> of the site.
- 7. The minimum number of parking spaces for the residential units will be 54, and the number of parking spaces for the commercial use will comply with the Zoning Ordinance.
- 8. This property is subject to a Common Driveway agreement recorded at Liber 26425, folio 122 among the land records of Montgomery County. The Common Driveway agreement sets forth the agreement between the subject property owners and the adjacent property owner to share certain portions of the restrictive properties for mutual ingress and egress from Battery Lane in order to achieve more efficient, convenient, and safer access to both properties.
- 9. Applicant shall submit a revised stormwater management concept plan to be approved prior to site plan.
- 10. The street commercial space in the planned building will be occupied by a "quality restaurant" as described in the Institute of Transportation Engineers (ITE) trip generation manual 7th edition, page 1703, not by any more intensive commercial use (i.e. one producing more peak hour traffic).

On October 8, 2010, the applicant submitted a revised Development Plan to Technical Staff reflecting the revised Binding Elements in accordance with the Planning Board's recommendations. *See* Revised DPA 10-2 (Exhibit 35(a)).

The Planning Board further determined that because the proposed amendment will not result in a substantial change over the last approved plan, in terms of design, scale and massing, a public hearing by the Hearing Examiner would not be necessary and that the case should be sent directly to the Council for final decision.

There has been no opposition to DPA 10-2, and no request has been made for a hearing. Therefore, under the provisions of Zoning Ordinance $\S59$ -D-1.74(c)(3), "the office of zoning and administrative hearings [OZAH] must forward the planning board's report and recommendation directly to the council," without a hearing by OZAH. In these kinds of cases, a draft resolution is prepared by OZAH based solely on the record prepared by Technical Staff, the Planning Board's transmittal letter and Applicant's compliance therewith.

The record is now complete, and the matter can be considered directly by the District Council without the need for a hearing or recommendation by the Hearing Examiner.

The District Council has reviewed DPA 10-2 and concluded that the DPA meets the requirements of the Zoning Ordinance, and its approval would be in the public interest. Based on this record, the District Council takes the following action.

ACTION

The County Council for Montgomery County, Maryland, sitting as the District Council for that portion of the Maryland-Washington Regional District located in Montgomery County, approves the following resolution:

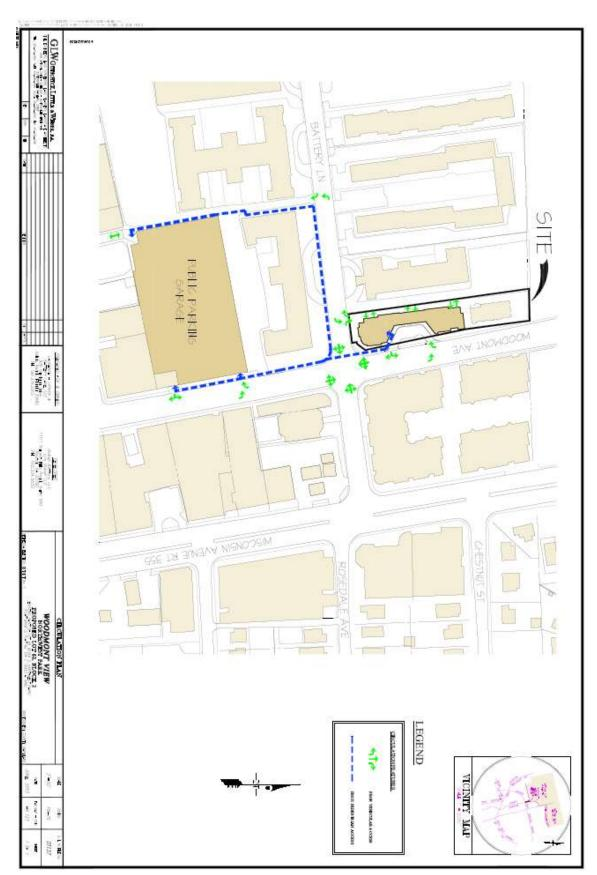
DPA 10-2, which requests an amendment to the Development Plan approved in April of 2007 in DPA 06-1, by allowing a maximum building height of 90 feet, by including 19% (9 MPDUs) and by specifying a maximum building coverage of 60.5%, **is hereby approved**, subject to the specifications and requirements of the Development Plan Amendment, Exhibit 35(a), **provided that** the DPA is submitted to the Hearing Examiner for certification within 10 days of the District Council's action, pursuant to the provisions of Zoning Ordinance §59-D-1.64.

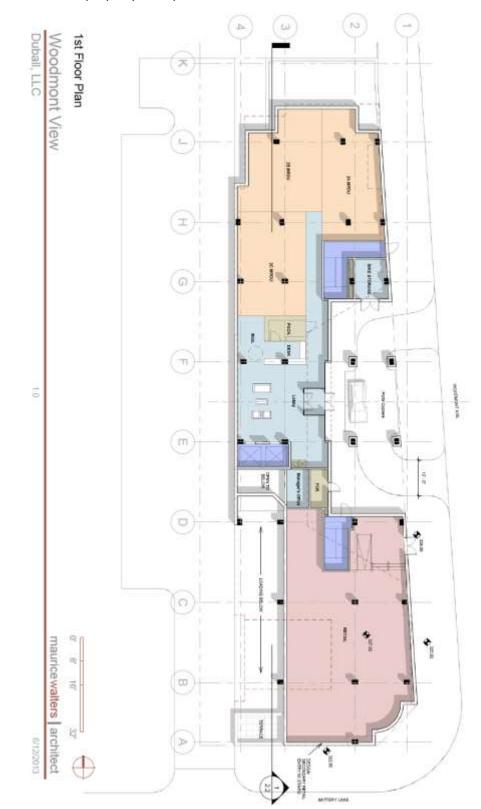
This is a correct copy of Council action.

nda M. Sau

Linda M. Lauer, Clerk of the Council

Attachment 4: Circulation Plan





Attachment 5: Revised property floor plans, elevation and section



Woodmont View Dubali, LLC 2nd Floor Plan

maurice walters architect 32 \oplus

07 87 167

2



